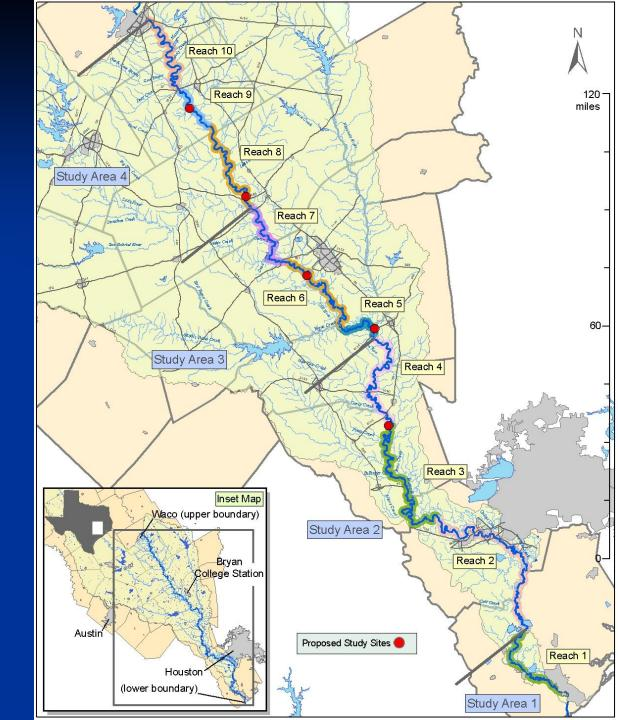
Study Areas, Reaches, and Sites



Study Areas and Reaches

			Upstream	Floodplain	Other	TCEQ
Proposed Study		River Mile	Boundary	/Channel	Geomorphic	Segment
Area	Reach	[USGS]	Landmark	Connectivity	Features	Number
4	10	364-403	Below Lake Brazos		High Sinuosity	
	9	346-364	Highway 7		Low Sinuosity	
	8	311-346	Farm Road 413	Moderate	"New"	1242
3	7	284-311	Little River		Channel	
	6	241-284	Little Brazos River			
	5	226-241	Yegua Creek	Low		
2	4	176-226	Navasota River			
	3	110-176	Clear Creek			1202
	2	25-110	Oyster Creek	High		
1	1	0-25	SH 332		Tidal	1201

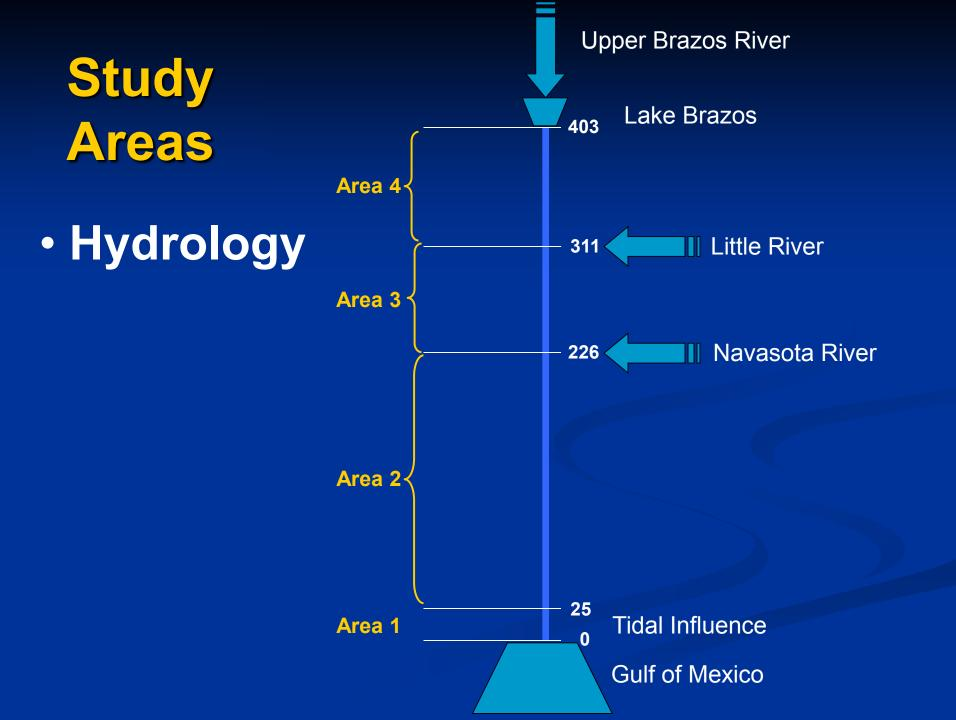
Middle and Lower Brazos River Upper Brazos River

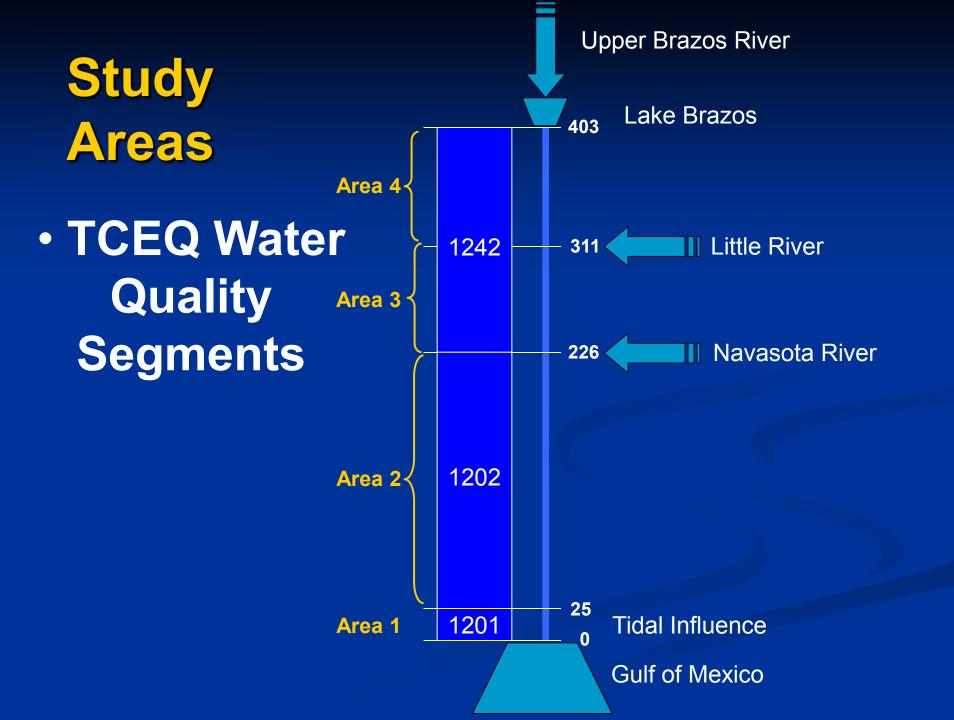
Lake Brazos

403

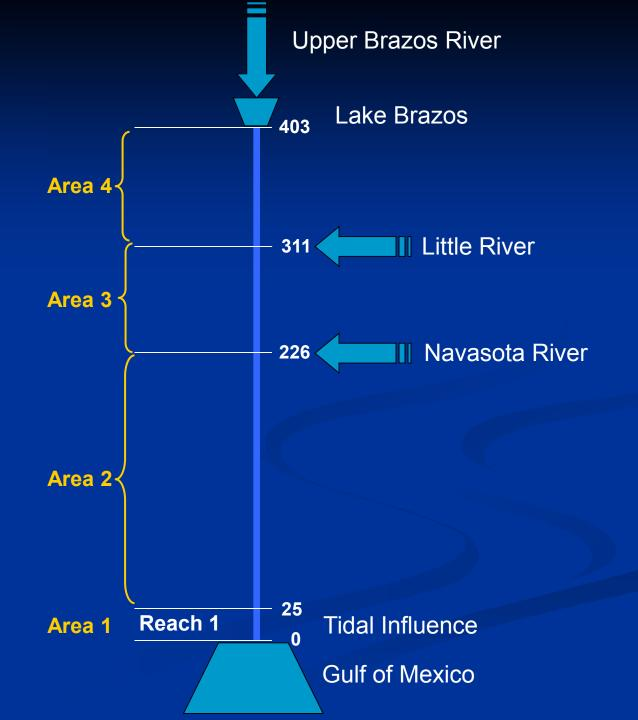
0

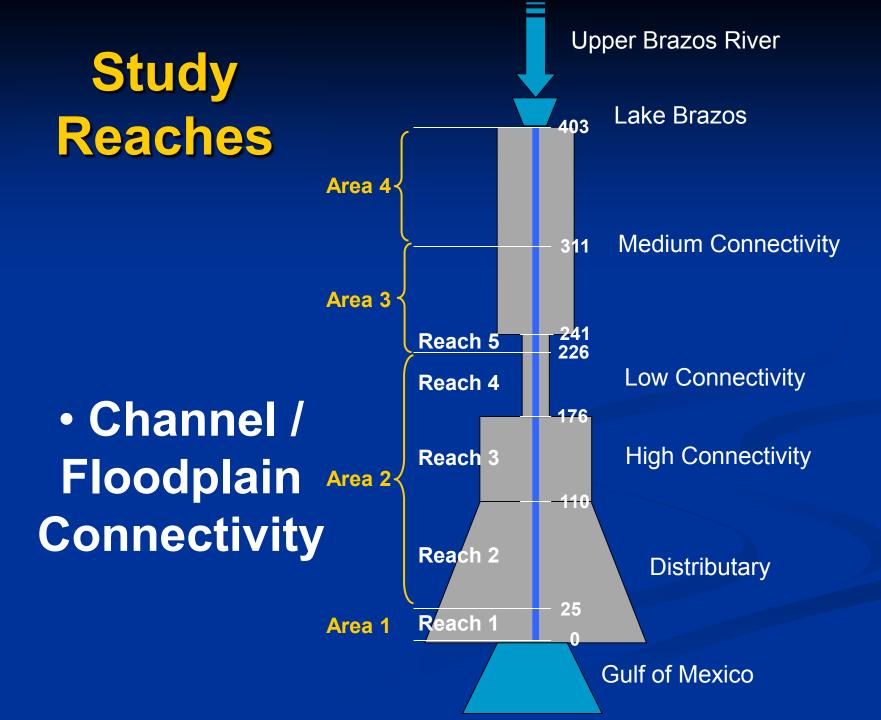
Gulf of Mexico

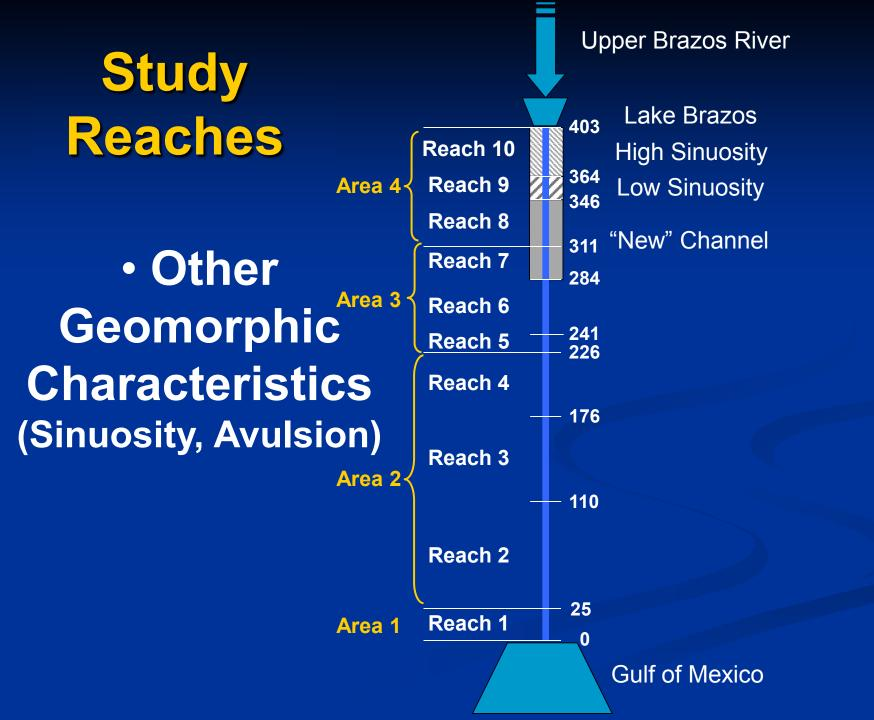




Study Reaches



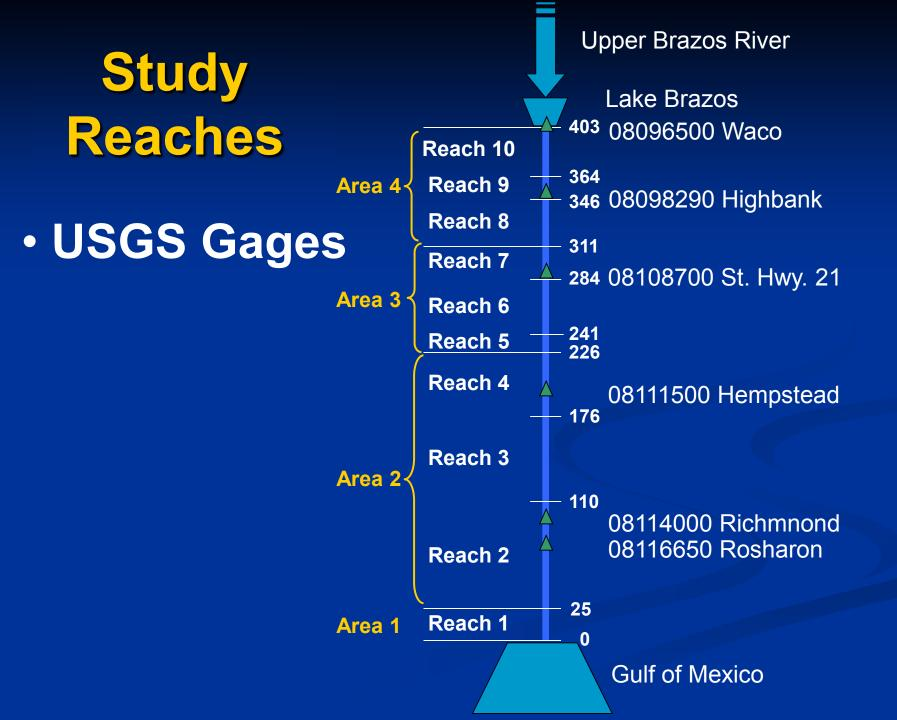




Study Reaches

Landmarks

Upper Brazos River 403 Lake Brazos Reach 10 364 Highway 7 Area 4 **Reach 9** 346 Farm Road 413 **Reach 8** 311 Little River Reach 7 284 Little Brazos River Area 3 **Reach 6** 241 Yegua Creek **Reach 5** 226 Navasota River **Reach 4 176 Clear Creek Reach 3** Area 2 **110** Oyster Creek Reach 2 **25** St. Highway 332 Reach 1 Area 1 0 **Gulf of Mexico**



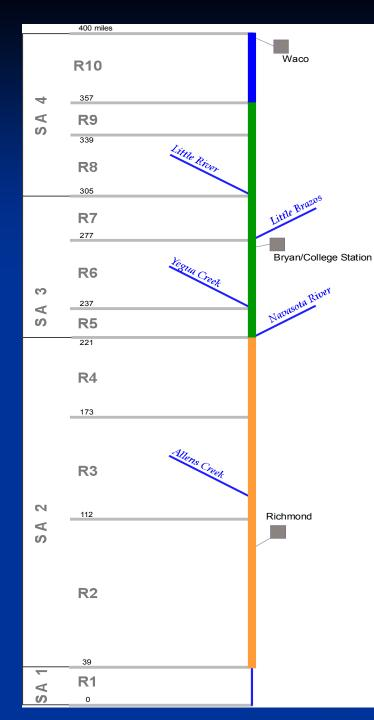
Study Sites



Study Site Selection

Fish and Mussels

Riparian Habitat

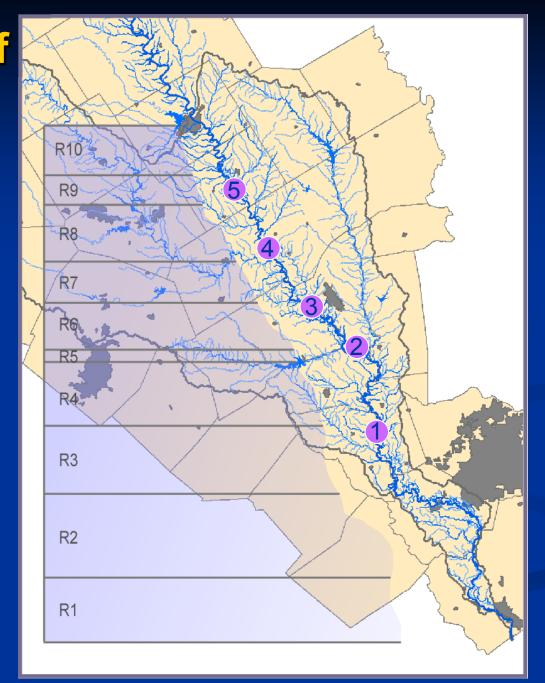


Mid-Lower Brazos River Fish Assemblage Pattern, 2000-2008

Source: TPWD/TIFP, Winemiller, Bonner

Fish Points of Interest

- 1. Brazos River downstream of Hwy 159 (12020)
- Brazos River upstream of Hwy 105 (12030)
- 3. Brazos River at Mussel Shoals (12050)
- 4. Brazos River at FM 485 (12080)
- Brazos River downstream of Hwy 7 (12087)

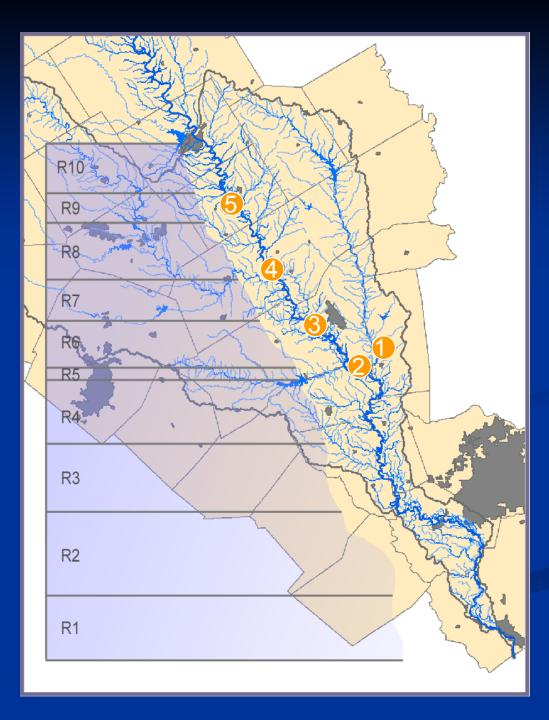


Mussel Points of Interest

Navasota River 1. Hwy 105

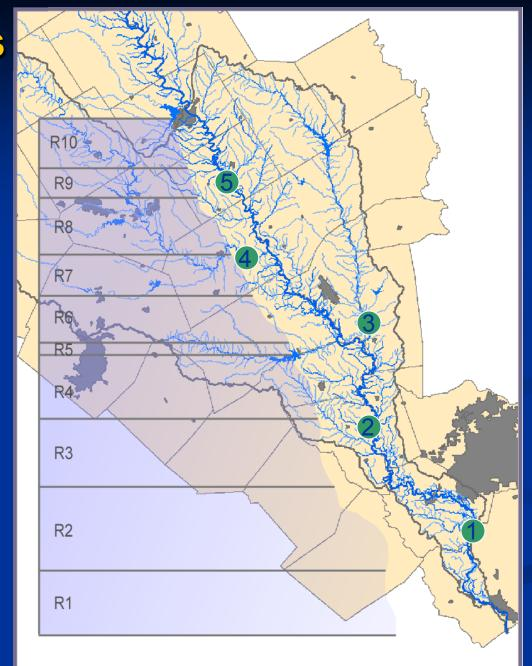
Brazos River

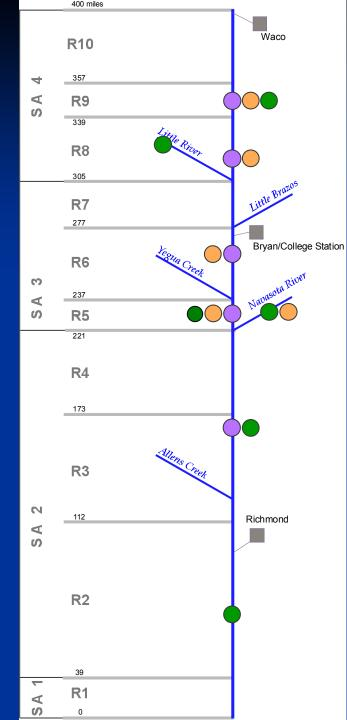
- 2. Hwy 105
- 3. Downstream of Hwy 21 at Mussel Shoals
- 4. **FM 485**
- 5. SH 7



Riparian Points of Interest

- 1. Brazos Bend State Park
- Brazos River downstream of Hwy 159 – Wildcat Bend (12020)
- 3. Navasota River at Site 12040
- 4. Little River at Site 12070
- 5. Brazos River downstream of Hwy 7 (12087)







Study Area 1 Reach 1

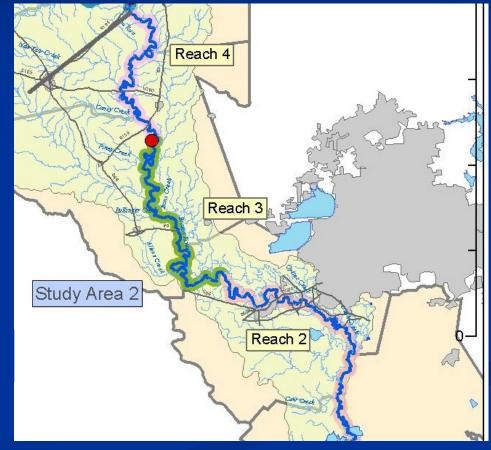
No study sites proposed at this time

- Highly modified channel limits ability to relate and manage flows to benefit riparian areas
- Tidal influence adds to complexity of habitat modeling
- Estuarine influence adds to biological complexity



Study Area 2 - Reaches 2, 3 and 4

- No studies planned in Reach 2 or 4
- Reach 3 Study Site near RM 175
- Fish assemblages in Reach 3 similar to upstream and downstream reaches
- Potential oxbow formation at Wildcat Bend near RM 170 and fairly intact riparian area



Reach 3 Study Components

Date: Mar 31, 2006 29'59'03.29" N

 Hydraulic and habitat modeling for fish and possibly mussels

 Baseline riparian assessment

 Associated instream flow sampling activities

Reach 3 Study Site Reach 3 upper boundary Fish Baseline Site 12020 Wildcat Bend Image/U.S. Geological Survey -00

2010 Google

96'05'56 45" W

elev

132 ft

Eve alt 31755 ft

Study Area 3 - Reaches 5, 6 and 7

Reach 5 Study Site

- Substantial data on fish and mussels
- Narrow corridor of riparian habitat
- Lateral connectivity with Navasota River

Reach 6 Study Site

- Substantial data on fish and mussels
- Limited riparian habitat
- Large rocky shoals at Mussel Shoals (RM 275)

Reach 7 – no studies at this time



Reach 5 Study Components

- Hydraulic and habitat modeling for fish and mussels
- Baseline riparian assessment
- Associated instream flow sampling activities



Reach 6 Study Components

 Hydraulic and habitat modeling for fish and mussels

 Associated instream flow sampling activities



Image © 2010 Digital Globe

Study Area 4 - Reaches 8, 9 and 10

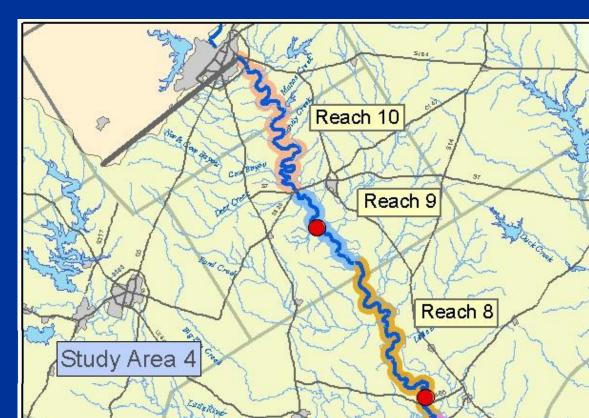
Reach 8 Study Site

- High diversity of fish and mussel habitat
- Fish assemblage similar to Reach 9 but channel conditions differ (habitat, connectivity, etc.)
- Limited riparian habitat

Reach 9 Study Site
High diversity of fish and mussel habitat


 Riparian habitat representative of study area

Reach 10 – no studies at this time




Reach 8 Study Components

- Hydraulic and habitat modeling for fish and possibly mussels
- Associated instream flow sampling activities



Reach 9 Study Components

- Hydraulic and habitat modeling for fish and mussels
- Baseline riparian assessment
- Associated instream flow sampling activities



Reach 9 Study Site

Baseline Fish Site 12087

Reach 9 Study Site