TEXAS
WATER
DEVELOPMENT
BOARD



CIRCULAR 3

TEXAS WATER DEVELOPMENT BOARD LIST OF PUBLICATIONS

JANUARY 1968

TEXAS WATER DEVELOPMENT BOARD

551.49 T312CI No.3

NO 1-3 - ochanges

CIRCULAR 3

TEXAS WATER DEVELOPMENT BOARD
LIST OF PUBLICATIONS

TEXAS WATER DEVELOPMENT BOARD

Mills Cox, Chairman Robert B. Gilmore Milton T. Potts Marvin Shurbet, Vice Chairman Groner A. Pitts W. E. Tinsley

Joe G. Moore, Jr., Executive Director

Authorization for use or reproduction of any material contained in this publication, i.e., not obtained from other sources, is freely granted without the necessity of securing permission therefor. The Board would appreciate acknowledgement of the source of original material so utilized.

Published and distributed by the Texas Water Development Board Post Office Box 12386 Austin, Texas 78711

TABLE OF CONTENTS

	Page
INTRODUCTION	1
INSTRUCTIONS FOR ORDERING PUBLICATIONS	1
INDEX MAP	2
TEXAS WATER COMMISSION PUBLICATIONS	3
BULLETINS	5
CIRCULARS	15
MEMORANDUM REPORTS	16
LIMITED-DISTRIBUTION REPORTS	16
PLANNING SERIES	18
MISCELLANEOUS UNNUMBERED PUBLICATIONS	20
STATE RECLAMATION DEPARTMENT REPORTS	31
TEXAS WATER DEVELOPMENT BOARD PUBLICATIONS	37
REPORTS	39
CIRCULARS	42
PLANNING SERIES	43
INDEX	45
Ground Water	47
Surface Water	50
Water-Resources Development Planning	51
Other Topics	51
ORDER BLANKS Follow p.	52



INTRODUCTION

On September 1, 1965 the Texas Water Commission (formerly, before February 1962, the State Board of Water Engineers) experienced a far-reaching realignment of functions and personnel, directed toward the increased emphasis needed for planning and developing Texas' water resources and for administering water rights. Realigned and concentrated in the Texas Water Development Board were the investigative, planning, development, research, financing, and supporting functions, including the reports review and publication functions. The name Texas Water Commission was changed to Texas Water Rights Commission, and responsibility for functions relating to waterrights administration was vested therein.

This circular lists only those publications held and distributed by the Texas Water Development Board. It contains listings of all Bulletins, Circulars, Memorandum Reports, Limited-Distribution Reports, and Water-Resources Planning Reports formerly printed and distributed by its predecessors, as well as most of the miscellaneous unnumbered reports and reports of the State Reclamation Department. Also listed are the three series of the Texas Water Development Board--Reports, Circulars, and a Planning Series--printed after the September 1, 1965 realignment.

For convenience to the user of these lists, a county and river basin location map is shown on the following page. An index of publications has also been included at the end of this report as an aid in determining which reports pertain to particular subjects and areas.

An asterisk (*) before the publication number on the following pages indicates that the publication is <u>out of print</u> and not available for distribution; however, most of these may be reviewed in the library of the Water Development Board. Information shown in brackets is explanatory in nature and not a part of a publication title. Reprint dates where applicable are shown in parentheses.

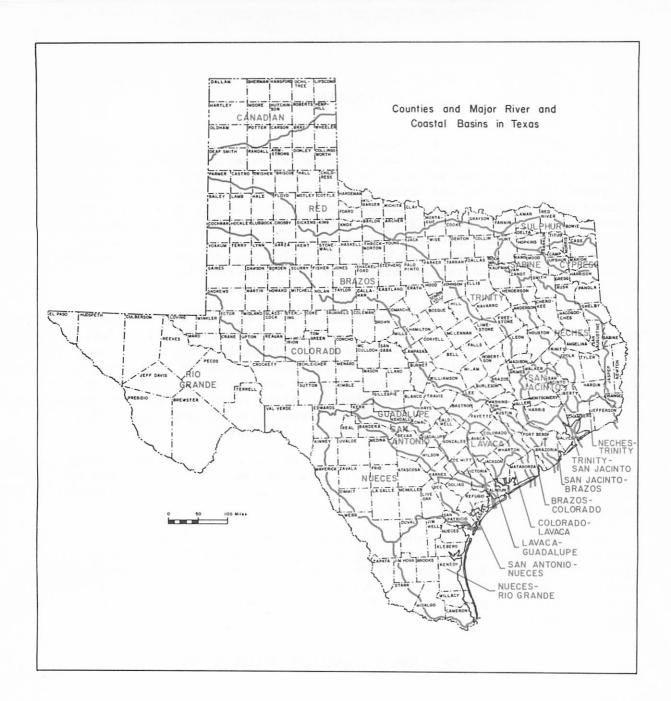
INSTRUCTIONS FOR ORDERING PUBLICATIONS

Address all orders to:

Texas Water Development Board P. O. Box 12386, Capitol Station Austin, Texas 78711

Unless otherwise indicated in the title listings, all publications are free of charge. No postage is required for shipment. Order blanks may be found in back of this Circular.

Prepayment is required for priced publications and may be made by postal or express money order, check, or in cash-exact amount-at sender's risk. In addition to the publication price, remittance <u>must</u> include the required 2% State sales tax unless a properly completed tax exemption certificate, applicable only to shipments to governmental organizations and to certain types of interstate shipments, accompanies the order. Tax exemption certificates will be furnished by the Board upon request. Checks and money orders should be made payable to the Texas Water Development Board.



TEXAS WATER COMMISSION
PUBLICATIONS

BULLETINS

- *B5001. Geology and Ground-Water Resources of the Houston District, Texas, by J. W. Lang, A. G. Winslow, and W. N. White. 59 pp., 15 figs., 3 pls., Oct. 1950.
- *B5003. Geology and Ground-Water Resources of Walker County, Texas, by A. G. Winslow. 52 pp., 4 figs., 2 pls., Oct. 1950.
- *B5004. Development of Ground Water for Irrigation in the Dell City Area, Hudspeth County, Texas, by R. A. Scalapino. 41 pp., 1 fig., 1 pl., Sept. 1950.
- B5101. Water Supply of the Houston Gulf Coast Region, by W. H. Goines, A. G. Winslow, and J. R. Barnes. 41 pp., 23 figs., Jan. 1951.
- *B5102. Summary of the Development of Ground Water for Irrigation in the Lobo Flats Area, Culberson and Jeff Davis Counties, Texas, by J. W. Hood and R. A. Scalapino. 29 pp., 1 fig., 2 pls., Sept. 1951.
- B5103. Ground-Water Resources of Parker County, Texas, by G. J. Stramel. 58 pp., 1 pl., Nov. 1951.
- *B5104. Irrigation Wells and Water-Level Fluctuations in the High Plains of Texas to Jan. 1951, by E. R. Leggat. 29 pp., 18 figs., Nov. 1951 (Mar. 1953).
- B5201. The Houston District, Texas, Pumpage and Decline of Artesian Pressure During 1950-51, by A. G. Winslow and T. R. Fluellen, Jr. 28 pp., 17 figs., Jan. 1952.
- B5202. Summary of Ground-Water Development in the Pecos Area, Reeves and Ward Counties, Texas, 1947-51, by J. W. Hood and D. B. Knowles. 13 pp., 6 figs., Jan. 1952.
- *B5203. Winter Garden District, Dimmit and Zavala Counties and Eastern Maverick County, Texas [Records of Wells], by D. E. Outlaw and others. 59 pp., 1 pl., Mar. 1952.
- *B5204. Ground-Water Resources in the Vicinity of Kenmore Farms, Kendall County, Texas, by W. O. George and W. W. Doyel. 17 pp., 2 figs., June 1952.
- *B5205. Texas Index of Surface Water Records, 1882-1951, Discharge, Sediment, Chemical Quality, and Water Temperature. 47 pp., May 1952.
- B5206. Results of Artificial Recharge of the Ground-Water Reservoir at E1 Paso, Texas, by R. W. Sundstrom and J. W. Hood. 21 pp., 7 figs., July 1952 (Mar. 1957).
- *B5207. Geology and Ground-Water Resources of Lynn County, Texas, by E. R. Leggat. 76 pp., 7 figs., 2 pls., Sept. 1952.
- B5208. Water Resources of Waller County, Texas, by T. R. Fluellen and W. H. Goines 60 pp., 8 figs., Sept. 1952.
- *B5209. Ground-Water Resources of Starr County, Texas, by O. C. Dale. 50 pp., 3 figs., 1 pl., Dec. 1952.
- *B5210. Ground-Water Resources of Ector County, Texas, by D. B. Knowles. 117 pp., 5 figs., 2 pls., Dec. 1952.
- *B5301. Ground-Water Resources of the Odell Sand Hills, Wilbarger County, Texas, by G. W. Willis and D. B. Knowles. 57 pp., 12 figs., Jan. 1953.
- *B5302. Records of Water-Level Measurements in Hale County, Texas, 1910-1953, by C. R. Follett. 44 pp., map, Oct. 1953.
- *B5303. Records of Water-Level Measurements in Lubbock County, Texas, 1936-1953, by C. R. Follett. 34 pp., map, Oct. 1953.

^{*} Out of print. See Introduction.

- *B5304. Records of Water-Level Measurements in Floyd County, Texas, 1913-1953, by C. R. Follett. 28 pp., map, Nov. 1953.
- B5305. Records of Water-Level Measurements in Deaf Smith County, Texas, 1914-1953, by C. R. Follett. 23 pp., map, Nov. 1953.
- B5306. Records of Water-Level Measurements in Lamb County, Texas, 1914-1953, by C. R. Follett. 21 pp., map, chart, Dec. 1953.
- B5307. Records of Water-Level Measurements in Swisher County, Texas, 1914-1953, by C. R. Follett. 25 pp., map, chart, Dec. 1953.
- *B5401. Pumpage of Ground Water and Decline of Artesian Pressure in the Houston District, Texas, During 1951 and 1952, by W. W. Doyel, A. G. Winslow, and W. L. Naftel. 31 pp., 21 figs., Jan. 1954 (June 1954).
- *B5402. Summary of Ground-Water Development in the Southern High Plains, Texas, by E. R. Leggat. 23 pp., 10 figs., Feb. 1954.
- *B5403. Ground-Water Resources of Cameron County, Texas, by O. C. Dale and W. O. George. 66 pp., 4 figs., 1 pl., Feb. 1954.
- *B5404. Records of Water-Level Measurements in Dallam, Hansford, Hartley, Hutchinson, Moore, Ochiltree, and Sherman Counties, Texas, compiled by C. R. Follett. 45 pp., 7 maps, chart, Mar. 1954.
- B5405. Records of Water-Level Measurements in Martin County, Texas, 1936-1953, compiled by C. R. Follett. 14 pp., chart, Apr. 1954.
- *B5406. Records of Water-Level Measurements in Bailey, Briscoe, Castro, Parmer, Potter, and Randall Counties, Texas, compiled by C. R. Follett. 59 pp., 6 maps, 5 charts, Apr. 1954.
- *B5407. Records of Water-Level Measurements in Cochran, Crosby, Gaines, Hockley, Lynn, and Terry Counties, Texas, compiled by C. R. Follett. 51 pp., 6 maps, 6 charts, Apr. 1954.
- B5408. Records of Water-Level Measurements in Loving and Ward Counties, Texas, compiled by C. R. Follett. 26 pp., 2 maps, chart, May 1954.
- B5409. Salt Water and Its Relation to Fresh Ground Water in Harris County, Texas, by A. G. Winslow and W. W. Doyel. 40 pp., 15 figs., June 1954.
- B5410. Ground-Water Development in the Southern High Plains of Texas, 1953, by E. R. Leggat. 9 pp., 2 figs., July 1954.
- *B5411. Ground-Water Resources of Tom Green County, Texas, by G. W. Willis. 105 pp., 12 figs., 2 pls., Sept. 1954.
- *B5412. Ground-Water Resources of the San Antonio Area, Texas, A Progress Report of Current Studies, by J. W. Lang. 32 pp., 6 figs., Aug. 1954.
- *B5413. Records of Wells in Bastrop County, Texas, by G. M. Austin. 47 pp., 1 pl., Sept. 1954.
 - B5414. Records of Water-Level Measurements in Reeves County, Texas, compiled by C. R. Follett. 31 pp., Sept. 1954.
- *B5415. Records of Water-Level Measurements in Culberson, Hudspeth, and Jeff Davis Counties, Texas, compiled by C. R. Follett. 34 pp., 3 maps, 4 charts, Nov. 1954.
- *B5416. Records of Water-Level Measurements in Atascosa and Frio Counties, Texas, compiled by B. W. Swartz. 26 pp., 2 maps, 2 charts, Dec. 1954.
- B5417. Records of Water-Level Measurements in El Paso County, Texas, compiled by C. R. Follett. 50 pp., map, Dec. 1954.
- B5418. Ground-Water Resources of Jones County, Texas, by A. G. Winslow, W. W. Doyel, and C. H. Gaum. 32 pp., 2 figs., 1 pl., Dec. 1954.
- *B5501. Records of Wells in Hays County, Texas, by K. J. DeCook and W. W. Doyel. 63 pp., 1 pl., Feb. 1955.

- B5502. Geology and Ground-Water Resources of Galveston County, Texas, by B. M. Petitt, Jr. and A. G. Winslow. 225 pp., 33 figs., 3 pls., Oct. 1955.
- B5503. Records of Water-Level Measurements in Haskell and Knox Counties, Texas, by C. R. Follett. 18 pp., 2 maps, 2 charts, Sept. 1955.
- B5601. Geology and Ground-Water Resources of Medina County, Texas, by C. L. R. Holt, Jr. 289 pp., 15 figs., 14 pls., Aug. 1956.
- B5602. Pumpage of Ground Water and Changes in Artesian Pressure in the Houston District and Baytown-LaPorte Area, Texas, 1953-55, by L. A. Wood. 41 pp., 23 figs., Feb. 1956.
- *B5603. Ground-Water Resources of the El Paso District, Texas, Progress
 Report No. 7, by R. E. Smith. 36 pp., 6 figs., 1 pl., Feb. 1956.
- *B5604. Ground-Water Resources of the Crane Sandhills, Crane County, Texas, by G. H. Shafer. 108 pp., 7 figs., 1 pl., Mar. 1956.
- *B5605. Basic Data and Summary of Ground-Water Resources of Chambers County, Texas, by W. W. Doyel. 91 pp., 9 figs., 1 pl., Feb. 1956.
- *B5606. Records of Water-Level Measurements in Bexar County, Texas, by C. R. Follett. 61 pp., map, 2 charts, Mar. 1956.
- B5607. Water-Level Decline Maps of 17 Counties, Southern High Plains, Texas, Jan. 1955 to Jan. 1956, by C. R. Follett. 20 pp., 17 maps, Apr. 1956.
- *B5608. Ground-Water Resources of the San Antonio Area, Texas, by B. M. Petitt, Jr. and W. O. George. Volume I, 85 pp., 25 figs., 12 pls., July 1956 [Out of print]; Volume II, Part I, 255 pp., 1 pl., July 1956; Volume II, Part II, 288 pp., July 1956; Volume II, Part III, 231 pp., 1 pl., July 1956.
 - B5609. Records of Water-Level Measurements in Medina County, Texas, 1930 to March 1956, by C. R. Follett. 25 pp., map, 2 charts, Apr. 1956.
- B5610. Records of Water-Level Measurements in Comal and Guadalupe Counties, Texas, 1933 to March 1956, by C. R. Follett. 34 pp., map, 2 charts, Apr. 1956.
- B5611. Records of Water-Level Measurements in Kinney, Uvalde, and Val Verde Counties, Texas, 1929 to March 1956, by C. R. Follett. 72 pp., 3 maps, 5 charts, May 1956.
- B5612. Records of Water-Level Measurements in Hays, Travis, and Williamson Counties, Texas, 1937 to May 1956, by C. R. Follett. 74 pp., 3 maps, 5 charts, July 1956.
- B5613. Records of Water-Level Measurements in Childress, Cottle, Hardeman, and King Counties, Texas, 1940 to Jan. 1956, by C. R. Follett. 28 pp., 4 maps, 4 charts, July 1956.
- B5614. Records of Water-Level Measurements in Foard and Wilbarger Counties, Texas, 1936 to Jan. 1956, by C. R. Follett. 32 pp., 2 maps, 4 charts, Aug. 1956.
- B5615. Ground-Water Resources of the Hueco Bolson, Northeast of El Paso, Texas, by D. B. Knowles and R. A. Kennedy. 270 pp., 21 figs., 1 pl., Aug. 1956.
- B5617. Records of Water-Level Measurements in Dimmit, Maverick, and Zavala Counties, Texas, 1920, 1928 to Sept. 1956, by C. R. Follett. 76 pp., 3 maps, 4 charts, Dec. 1956.
- *B5701. Artificial-Recharge Experiments at McDonald Well Field, Amarillo, Texas, by E. A. Moulder and D. R. Frazor. 37 pp., 15 figs., Jan. 1957.
- *B5702. Records of Water Levels in Bastrop and Caldwell Counties, Texas, 1937 through Dec. 1956, by B. W. Swartz. 24 pp., 2 maps, 2 charts, Apr. 1957.

- *B5703. Records of Water Levels in Aransas and San Patricio Counties, Texas, 1938 Through Dec. 1956, by B. W. Swartz. 26 pp., 2 maps, 2 charts, Apr. 1957.
 - B5704. Geology and Ground-Water Resources of Lamb County, Texas, by E. R. Leggat. 187 pp., 19 figs., 3 pls., Mar. 1957.
- B5705. Water Level Decline Maps, 1956 to 1957, and Water Levels In Observation Wells in 20 Counties in the Southern High Plains, Texas, compiled by C. R. Follett. 44 pp., 20 maps, Apr. 1957.
- B5706. The Use of Ground Water for Irrigation in Childress County, Texas, by G. H. Shafer. 21 pp., 3 figs., Mar. 1957.
- *B5707. Water Level Maps and Water Levels in Observation Wells in the North High Plains, Texas, by C. R. Follett. 17 pp., 7 maps, May 1957 (Revised Aug. 1957).
 - B5708. Records of Wells in Travis County, Texas, by Ted Arnow. 32 pp., 1 fig., 1 pl., July 1957.
 - B5709. Geology and Ground-Water Resources of Tarrant County, Texas, by E. R. Leggat. 187 pp., 26 figs., 9 pls., Sept. 1957.
- *B5710. Ground-Water Geology of Wilson County, Texas, by R. B. Anders. 66 pp., 9 figs., 3 pls., July 1957.
- B5711. Ground-Water Resources of Goliad County, Texas, by O. C. Dale, E. A. Moulder, and Ted Arnow. 97 pp., 8 figs., 3 pls., Sept. 1957.
- *B5712. Ground-Water Geology of the Alpine Area, Brewster, Jeff Davis, and Presidio Counties, Texas, by R. T. Littleton and G. L. Audsley. 91 pp., 9 figs., 2 pls., Sept. 1957.
- *B5801. Ground-Water Geology in the Vicinity of Dove & Croton Creeks, Stonewall, Kent, Dickens, and King Counties, Texas, With Special Reference to Salt-Water Seepage, by L. G. McMillion. 57 pp., 11 figs., 2 pls., July 1958.
- *B5802. Ground-Water Conditions in Carson County, Texas, by Chris Gard. 120 pp., 6 figs., 2 pls., Aug. 1958.
- *B5803. Ground-Water Geology of Real County, Texas, by A. T. Long. 50 pp., 10 figs., 3 pls., Oct. 1958.
- B5804. Records of Water-Level Measurements in Jackson, Matagorda, and Wharton Counties, Texas, 1934 to April 1958, by F. A. Rayner. 36 pp., 3 maps, 3 charts, Dec. 1958.
- *B5805. Pumpage of Ground Water and Fluctuations of Water Levels in the Houston District and Baytown-LaPorte Area, Texas, 1955-57, by L. A. Wood. 43 pp., 27 figs., Dec. 1958.
- *B5806. Records of Water-Level Measurements in Collingsworth, Hemphill, Roberts, and Wheeler Counties, Texas, 1937 Through July 1958, by F. A. Rayner. 26 pp., 4 maps, 3 charts, Dec. 1958.
- *B5807-A. Compilation of Surface Water Records in Texas Through September 1957. 505 pp., Sept. 1958. Price: \$12.25.
- *B5807-B. Texas Index of Surface Water Records, Discharge, Sediment, Chemical Quality, and Water Temperature. 61 pp., Nov. 1958.
- B5807-C. Summary of Peak Flood Flow Measurements and Other Measurements of Stream Discharge in Texas at Points Other Than Gaging Stations. 262 pp., 4 pls., Feb. 1959 (June 1961). Price: \$7.75.
- B5807-D. Channel Gain and Loss Investigations, Texas Streams, 1918-1958. 278 pp., 31 figs., Apr. 1960. Price: \$3.00.
- *B5807-E. Texas Stream-Gaging Program: Evaluation and Recommendations. 37 pp., 4 figs., 2 pls., Oct. 1960.
- *B5808. Pumpage of Ground Water and Changes in Water Levels in Galveston County, Texas, 1952-57, by L. A. Wood. 28 pp., 13 figs., 1 pl., Dec. 1958.

B5901. Records of Water-Level Measurements in Chambers, Liberty, and Montgomery Counties, Texas, 1931 Through April 1958, by F. A. Rayner. 35 pp., 3 maps, 3 charts, Jan. 1959.

*B5902. Records of Water-Level Measurements in Bell, McLennan, and Somervell Counties, Texas, 1930 Through 1957, by F. A. Rayner. 20 pp...

3 maps, 3 charts, Feb. 1959.

*B5903. Records of Water-Level Measurements in Crockett, Glasscock, Reagan, Upton, and Terrell Counties, Texas, 1937 Through 1957, by F. A. Rayner. 23 pp., 4 maps, 3 charts, Mar. 1959.

B5904. Records of Water-Level Measurements in Brazoria, Fort Bend, and Waller Counties, Texas, 1931 Through June 1958, by F. A. Rayner.

57 pp., 6 figs., 3 maps, Feb. 1959.

*B5905. Chemical Composition of Texas Surface Waters, 1956. 59 pp., Jan.

*B5906. Records of Water-Level Measurements in Crane and Midland Counties, Texas, 1937 Through 1957, by F. A. Rayner. 14 pp., 2 maps, 2 charts, Mar. 1959.

*B5907. Records of Water-Level Measurements in Mitchell, Nolan, Sterling, and Tom Green Counties, Texas, 1938 Through 1957, by F. A. Rayner. 30 pp., 3 maps, 3 charts, Mar. 1959.

*B5908. Water-Level Measurements and Maps, Southern High Plains, Texas, 1958 and 1959, by F. A. Rayner. 49 pp., 23 maps, June 1959.

*B5909. Water-Level Measurements and Maps, Northern High Plains, Texas, 1958 and 1959, by F. A. Rayner. 19 pp., 8 maps, Aug. 1959.

*B5910. Water Requirements Survey for Texas [prepared by Bureau of Business Research, University of Texas]. 82 pp., 1 pl., July 1959. Price: \$2.00.

B5911. Ground-Water Geology of Bexar County, Texas, by Ted Arnow. 62 pp., 13 figs., 4 pls., Oct. 1959. Price: \$1.00

B5912. Inventory and Use of Sedimentation Data in Texas [prepared by Soil Conservation Service U.S.D.A.]. 89 pp., 5 figs., 2 pls., Jan. 1959. Price: \$1.25.

B5913. Texas Index of Meteorological Data [1885-1959]. 59 pp., Oct. 1959. Price: \$0.80.

*B5914. A Study of Droughts in Texas, by R. L. Lowry, Jr. 81 pp., 1 fig., 11 pls., Dec. 1959. Price: \$1.00.

B5915. Chemical Composition of Texas Surface Waters, 1957, by L. S. Hughes. 80 pp., Nov. 1959. Price: \$0.70.

B5916. Geology and Ground-Water Resources of Winkler County, Texas, by Sergio Garza and J. B. Wesselman. 216 pp., 15 figs., 8 pls., Nov. 1959.

B6001. Surface Runoff from Texas Watersheds and Sub-Basins. 274 pp., 2 figs., 2 maps, Feb. 1960. Price: \$3.00.

* B6002. Brine Production and Disposal on the Lower Watershed of Chambers and Richland Creeks, Navarro County, Texas, by F. L. Osborne, Jr. and V. M. Shamburger, Jr. 73 pp., 4 figs., 2 pls., Mar. 1960.

*B6003. Geology and Ground-Water Resources of Dimmit County, Texas, by C. C. Mason. 251 pp., 10 figs., 13 pls., June 1960.

*B6004. Geology and Ground-Water Resources of Hays County, Texas, by K. J. DeCook. 170 pp., 10 figs., 7 pls., Aug. 1960.

*B6005. Water-Level Measurements in Culberson, Hudspeth, and Jeff Davis Counties, Texas, by Jack Stearman. 9 pp., 3 maps, Apr. 1960.

*B6006. Monthly Reservoir Evaporation Rates for Texas, 1940 Through 1957. 95 pp., 5 pls., May 1960. Price: \$1.25.

- *B6007. Ground-Water Geology of Karnes County, Texas, by R. B. Anders. 110 pp., 10 figs., 4 pls., July 1960.
- B6008. Water Levels in Observation Wells in Cameron, Hidalgo, and Starr Counties, Texas, 1950-1959, by Jack Stearman. 9 pp., 3 maps, May 1960.
- B6009. Water Levels in Observation Wells in Haskell and Knox Counties, Texas, 1956-1960, by Jack Stearman. 11 pp., 2 maps, 2 charts, June 1960.
- *B6010. Geology and Ground-Water Resources of Hale County, Texas, by J. G. Cronin and L. C. Wells. 158 pp., 17 figs., 3 pls., Nov. 1960.
- *B6011. Water Levels in Observation Wells, Southern High Plains, Texas, 1959 and 1960, by Jack Stearman. 49 pp., 23 maps, July 1960.
- *B6012. Water Levels in Observation Wells, Northern High Plains, Texas, 1958-1960, by Jack Stearman. 19 pp., 8 maps, Aug. 1960.
- *B6013. Geology and Ground-Water Resources of Grayson County, Texas, by E. T. Baker, Jr. 155 pp., 19 figs., 1 pl., Sept. 1960.
- B6014. Ground-Water Resources of the Lower Rio Grande Valley Area, Texas, by R. C. Baker and O. C. Dale. Volume I, 88 pp., 10 figs., 14 pls., Feb. 1961; Volume II, 340 pp., 1 pl., Feb. 1961.
- B6015. Water Levels in Observation Wells in Atascosa and Frio Counties, Texas, 1955-1960, by Jack Stearman. 11 pp., 2 maps, 2 charts, Sept. 1960.
- *B6016. Reconnaissance Investigation of the Ground Water Resources of the Canadian River Basin, Texas. 33 pp., 1 fig., 4 pls., Sept. 1960.
- B6017. Ground-Water Geology of the Hickory Sandstone Member of the Riley Formation, McCulloch County, Texas, by C. C. Mason. 89 pp., 14 figs., 1 pl., Feb. 1961 (May 1965).
- *B6018. Irrigation in Texas in 1958. 254 pp., 2 pls., Nov. 1960.
- B6019. Consumptive Use of Water by Major Crops in Texas, by L. L. McDaniels. 51 pp., Nov. 1960 (Sept. 1961, July 1962).
- *B6101. Water Levels in Observation Wells, Southern High Plains, Texas, 1960 and 1961, compiled by D. C. Draper. 56 pp., 26 maps, Mar. 1961.
- *B6102. Geology and Ground-Water Resources of Carson County and Part of Gray County, Texas, Progress Report No. 1, by A. T. Long, Jr. 49 pp., 11 figs., Mar. 1961.
- B6103. Annual Water-Level Measurements in Observation Wells, Northern High Plains, Texas, 1960 and 1961, compiled by R. C. Lucas. 21 pp., 9 maps, Mar. 1961.
- *B6104. Chemical Composition of Texas Surface Waters, 1958, by L. S. Hughes and Wanda Jones. 88 pp., 3 figs., 1 pl., Apr. 1961.

 Price: \$1.00.
- *B6105. Ground-Water Geology of Live Oak County, Texas, by R. B. Anders and E. T. Baker, Jr. 128 pp., 7 figs., 5 pls., Apr. 1961.
- *B6106. Geology and Ground-Water Resources of Pecos County, Texas, by C. A. Armstrong and L. G. McMillion. Volume I, 250 pp., 12 figs., 15 pls., Oct. 1961; Volume II, 298 pp., Oct. 1961.
- *B6107. A Summary of the Occurrence and Development of Ground Water in the Southern High Plains of Texas, by J. G. Cronin. 110 pp., 19 figs., Sept. 1961.
 - B6108. Silt Load of Texas Streams, A Compilation Report, June 1889-September 1959, compiled by I. M. Stout, L. C. Bentz, and H. W. Ingram. 242 pp., 1 pl., Dec. 1961.

*B6109. Geology and Ground-Water Resources of the Northern High Plains of Texas, Progress Report No. 1, by W. H. Alexander, Jr. 47 pp., 5 figs., 4 pls., Nov. 1961 (June 1964).

*B6110. Ground-Water Reconnaissance of the Marfa Area, Presidio County,

Texas, by M. E. Davis. 44 pp., 4 figs., Dec. 1961.

*B6111. A Reconnaissance of the Ground-Water Resources of the Marathon Area, Brewster County, Texas, by K. J. DeCook. 54 pp., 3 figs., 2 pls., Dec. 1961.

- B6201. Recharge, Discharge, and Changes in Ground-Water Storage in the Edwards and Associated Limestones, San Antonio Area, Texas, A Progress Report on Studies, 1955-59, by Sergio Garza. 51 pp., 16 figs., 3 pls., Jan. 1962.
- *B6202. Ground-Water Resources of Victoria and Calhoun Counties, Texas, by R. F. Marvin, G. H. Shafer, and O. C. Dale. 161 pp., 8 figs., 10 pls., Jan. 1962.
- B6203. Ground-Water Resources of the Lower Mesilla Valley, Texas and New Mexico, by E. R. Leggat, M. E. Lowry, and J. W. Hood. 199 pp., 20 figs., 3 pls., Mar. 1962.
- B6204. Development of Ground Water in the El Paso District, Texas, 1955-60, Progress Report No. 8, by E. R. Leggat. 65 pp., 12 figs., 5 pls., Mar. 1962.
- B6205. Chemical Composition of Texas Surface Waters, 1959, by L. S. Hughes and Wanda Shelby. 109 pp., 3 figs., 1 pl., Apr. 1962.
- B6206. Research in the Problem of Scaling of Electrodialysis Demineralizers, by D. A. Cowan. 40 pp., 14 figs., Apr. 1962.
- *B6207. Water-Level Measurements through 1962 in Selected Observation Wells, Southern High Plains, Texas, compiled by the Staff of the Well Observation Program of the Ground Water Division. 158 pp., 26 maps, 3 charts, June 1962.
- *B6208. Ground-Water Geology of Edwards County, Texas, by A. T. Long. 128 pp., 9 figs., 1 pl., Apr. 1962.
- B6209. Ground-Water Resources of Haskell and Knox Counties, Texas, by William Ogilbee and F. L. Osborne, Jr. 185 pp., 6 figs., 7 pls., Aug. 1962.
- *B6210. Ground-Water Geology of Bandera County, Texas, by R. D. Reeves and F. C. Lee. 78 pp., 4 figs., 1 pl., May 1962.
- B6211. Pumpage of Ground Water and Fluctuation of Water Levels in the Houston District and the Baytown-La Porte Area, Texas, 1957-61, by R. B. Anders and W. L. Naftel. 56 pp., 26 figs., June 1962.
- *B6212. Geology and Ground-Water Resources of Uvalde County, Texas, by F. A. Welder and R. D. Reeves. 263 pp., 11 figs., 5 pls., July 1962.
- B6213. Annual Water-Level Measurements in Observation Wells, Northern High Plains, Texas, 1961 and 1962, compiled by the Staff of the Well Observation Section of the Ground Water Division. 21 pp., 9 maps, July 1962.
- B6214. Geology and Ground-Water Resources of Reeves County, Texas, by William Ogilbee, J. B. Wesselman, and Burdge Irelan. Volume I, 213 pp., 10 figs., 13 pls., Sept. 1962; Volume II, 248 pp., Sept. 1962.
- B6215. Chemical Composition of Texas Surface Waters, 1960, by L. S. Hughes and Wanda Shelby. 109 pp., 3 figs., pl., Dec. 1962.
- B6216. Geology and Ground-Water Resources of Kinney County, Texas, by R. R. Bennett and A. N. Sayre. 176 pp., 15 figs., 26 pls., Dec. 1962.

- *B6301. Availability of Ground Water from the Goliad Sand in the Alice Area, Texas, by C. C. Mason. 113 pp., 17 figs., pl., Mar. 1963.
- B6302. Availability and Quality of Ground Water in Smith County, Texas, by J. W. Dillard. 124 pp., 6 figs., 17 pls., May 1963.
- B6303. Pumpage of Ground Water and Changes in Water Levels in Galveston County, Texas, 1958-62, by R. B. Anders and W. L. Naftel. 37 pp., 12 figs., pl., Mar. 1963.
- B6304. Chemical Composition of Texas Surface Waters, 1961, by L. S. Hughes and Wanda Shelby. 130 pp., 4 figs., 1 pl., Sept. 1963.
- *B6305. Reconnaissance Investigation of the Ground-Water Resources of the Gulf Coast Region, Texas, by L. A. Wood, R. K. Gabrysch, and Richard Marvin. 123 pp., 18 figs., 15 pls., June 1963.
 - B6306. Reconnaissance Investigation of the Ground-Water Resources of the Red River, Sulphur River, and Cypress Creek Basins, Texas, by E. T. Baker, Jr., A. T. Long, Jr., R. D. Reeves, and L. A. Wood. 137 pp., 18 figs., 22 pls., July 1963.
 - B6307. Reconnaissance Investigation of the Ground-Water Resources of the Sabine River Basin, Texas, by B. B. Baker, J. W. Dillard, V. L. Souders, and R. C. Peckham. 63 pp., 7 figs., 8 pls., Aug. 1963.
 - B6308. Reconnaissance Investigation of the Ground-Water Resources of the Neches River Basin, Texas, by B. B. Baker, R. C. Peckham, J. W. Dillard, and V. L. Souders. 75 pp., 11 figs., 11 pls., Aug. 1963.
 - B6309. Reconnaissance Investigation of the Ground-Water Resources of the Trinity River Basin, Texas, by R. C. Peckham, V. L. Souders, J. W. Dillard, and B. B. Baker. 120 pp., 18 figs., 17 pls., Sept. 1963.
- *B6310. Reconnaissance Investigation of the Ground-Water Resources of the Brazos River Basin, Texas, by J. G. Cronin, C. R. Follett, G. H. Shafer, and P. L. Rettman. 163 pp., 24 figs., 11 pls., Dec. 1963.
- *B6311. Floods in Texas--Magnitude and Frequency of Peak Flows, by J. L. Patterson. 223 pp., 19 figs., 2 pls., Dec. 1963.
- *B6312. Ground-Water Resources of Refugio County, Texas, by C. C. Mason. 127 pp., 15 figs., 5 pls., Oct. 1963.
- B6401. Research on Evaporation Retardation in Small Reservoirs, 1958-63, by W. W. Meinke and W. J. Waldrip. 89 pp., 15 figs., Mar. 1964.
- B6402. Geology and Ground-Water Resources of Carson County and Part of Gray County, Texas, Progress Report No. 2, by G. D. McAdoo, E. R. Leggat, and A. T. Long. 30 pp., 8 figs., Mar. 1964.
- *B6403. Fifty Years of Water Development in Texas, by S. D. Breeding, P. B. Jones, R. W. Harden, H. M. Cook, and J. P. Dougherty. 35 pp., 1 fig., Apr. 1964.
- B6404. Conservation Storage Reservoirs in Texas, Some Aspects and Chronology of Surface-Water Resources Development, by L. L. McDaniels. 51 pp., 1 fig., 1 pl., Apr. 1964.
- B6405. Reconnaissance of the Chemical Quality of Surface Waters of the Sabine River Basin, Texas and Louisiana, by L. S. Hughes and D. K. Leifeste. 74 pp., 12 figs., 2 pls., May 1964.
- B6406. Geology and Ground-Water Resources of Hardin County, Texas, by E. T. Baker, Jr. 199 pp., 26 figs., 8 pls., June 1964.
- B6407. Base-Flow Studies: Pedernales River, Texas, Quantity and Quality, April-May 1962, by P. H. Holland and L. S. Hughes. 19 pp., 2 figs., 1 pl., June 1964.
- *B6408. Dams and Reservoirs in Texas, Historical and Descriptive Information, by C. L. Dowell. 256 pp., 19 photos, 1 pl., July 1964.

B6409. Reconnaissance Investigation of the Ground-Water Resources of the Guadalupe, San Antonio, and Nueces River Basins, Texas, by W. H. Alexander, Jr., B. N. Myers, and O. C. Dale. 118 pp., 19 figs., 14 pls., Aug. 1964.

B6410. Suspended-Sediment Load of Texas Streams, Compilation Report, October 1959-September 1961, by E. A. Adey and H. M. Cook. 56 pp., 1 pl.,

Nov. 1964.

B6411. Chemical Quality of Surface Waters in the Hubbard Creek Watershed, Texas, Progress Report, September 1963, by C. H. Hembree and J. F. Blakey. 50 pp., 23 figs., Nov. 1964.

B6412. Occurrence and Quality of Ground Water in Stephens County, Texas, by

D. C. Bayha. 96 pp., 6 figs., 3 pls., Sept. 1964.

- B6413. Water-Supply Limitations on Irrigation from the Rio Grande in Starr, Hidalgo, Cameron, and Willacy Counties, Texas, by J. J. Vander-tulip, L. L. McDaniels, and O. C. Rucker. 80 pp., 19 figs., Nov. 1964.
- B6413-A. Appendices to Bulletin 6413, Water-Supply Limitations on Irrigation from the Rio Grande in Starr, Hidalgo, Cameron, and Willacy Counties, Texas, by J. T. Carr, Jr., I. G. Janca, R. T. Warzecha, R. B. Hendricks, A. E. Richardson, H. H. Porterfield, Jr., and P. T. Gillett. 137 pp., 10 figs., Aug. 1965.

*B6414. Analysis of Unit Hydrographs for Small Watersheds in Texas, by W. L.

Meier, Jr. 65 pp., 21 figs., Aug. 1964.

B6415. Occurrence and Quality of Ground Water in Young County, Texas, by D. E. Morris. 106 pp., 9 figs., 3 pls., Dec. 1964.

B6501. Chemical Composition of Texas Surface Waters, 1962, by L. S. Hughes and J. F. Blakey. 167 pp., 4 figs., 1 pl., Jan. 1965.

B6502. Reconnaissance Investigations of the Ground-Water Resources of the Rio Grande Basin, Texas [a 3-part report: (1) the Upper Basin by M. E. Davis and E. R. Leggat; (2) the Middle Basin by J. B. Brown, L. T. Rogers, and B. B. Baker; and (3) the Lower Basin by R. C. Baker]. 213 pp., 43 figs., 17 pls., July 1965.

B6503. Base-Flow Studies, Guadalupe River, Comal County, Texas, Quantity, March 1962, by Pat H. Holland. 6 pp., 1 fig., 1 pl., Mar. 1965.

B6504. The Current Status of Weather Modification, A Summary--1964, by J. T. Carr, Jr. 75 pp., 8 figs., Apr. 1965.

B6505. Base-Flow Studies, Llano River, Texas, Quantity and Quality, by Pat H. Holland and H. B. Mendieta. 20 pp., 4 figs., 1 pl., Mar. 1965.

B6506. Base-Flow Studies, Lampasas River, Texas, Quantity and Quality, June 3-6, 1963, by W. B. Mills and Jack Rawson. 16 pp., 4 figs., 2 pls., Mar. 1965.

B6507. Water-Level Data from Observation Wells in Pecos and Reeves Counties, Texas, by W. R. Muse. 59 pp., 8 figs., 2 pls., Apr. 1965.

B6508. Analog Model Study of Ground-Water in the Houston District, Texas, by L. A. Wood and R. K. Gabrysch [Contains a section on design, construction, and use of electric analog models, by E. P. Patton, Jr.]. 103 pp., 43 figs., May 1965.

B6509. Water-Delivery Study, Nueces River, Texas, Quantity and Quality, August 1963, by S. P. Sauer and J. F. Blakey. 22 pp., 6 figs.,

5 pls., Apr. 1965.

B6510. Base-Flow Studies, San Gabriel River, Texas, Quantity and Quality, March 16-18, 1964, by D. K. Leifeste and J. T. Smith. 17 pp., 8 figs., 1 pl., Apr. 1965.

B6511. Base-Flow Studies, Cibolo Creek, Texas, Quantity and Quality, March 5-7, 1963, by Pat H. Holland and C. T. Welborn. 13 pp., 3 figs., 1 pl., Apr. 1965.

B6512. Symposium on Consideration of Droughts in Water Planning [A series of technical papers presented at the April 28-30, 1965 meeting of the Texas Section, American Society of Civil Engineers].

178 pp., 36 figs., Apr. 1965 (Oct. 1966).

B6513. Availability and Quality of Ground Water in Leon County, Texas, by R. C. Peckham. 44 pp., 8 figs., 11 pls., May 1965.

B6514. Development of Ground Water in the El Paso District, Texas, 1960-63, Progress Report No. 9, by M. E. Davis. 34 pp., 9 figs., 6 pls., May 1965.

B6515. Inventory of Texas Irrigation, 1958 and 1964, by P. T. Gillett and I. G. Janca. 317 pp., 6 pls., June 1965.

B6516. Geology and Ground-Water Resources of Orange County, Texas, by J. B. Wesselman. 112 pp., 16 figs., 4 pls., July 1965.

B6517. Ground-Water Resources of Camp, Franklin, Morris, and Titus Counties, Texas, by M. E. Broom, W. H. Alexander, Jr., and B. N. Myers. 153 pp., 13 figs., 3 pls., July 1965.

B6518. Ground-Water Resources of DeWitt County, Texas, by C. R. Follett and R. K. Gabrysch. 113 pp., 10 figs., 4 pls., Aug. 1965.

B6519. Ground-Water Conditions in Menard County, Texas, by R. C. Baker, O. C. Dale, and G. H. Baum. 92 pp., 6 figs., 2 pls., Aug. 1965.

B6520. Ground-Water Resources of La Salle and McMullen Counties, Texas, by H. B. Harris. 96 pp., 16 figs., 5 pls., Aug. 1965.

B6521. Investigation of Ground-Water Contamination, Rhineland Area, Knox County, Texas, by H. D. Holloway. 39 pp., 7 figs., 2 pls., Aug. 1965.

CIRCULARST

- *C62-01. The Present Reconnaissance Study Program of the Chemical Quality of Streams in Texas. 17 pp., Apr. 1962.
 - C62-02. Drainage Areas of Texas Streams, Sabine River Basin and Sabine-Neches Coastal Area. 24 pp., 2 figs., Oct. 1962.
- C62-03. Drainage Areas of Texas Streams, Neches River Basin and Neches-Trinity Coastal Area. 15 pp., 2 figs., Oct. 1962.
- C62-04. Texas Index of Surface Water Records, 1882-1961, Discharge, Sediment, Chemical Quality, and Water Temperature. 67 pp., Nov. 1962.
- C62-05. Drainage Areas of Texas Streams, San Jacinto River Basin and San Jacinto-Brazos Coastal Area. 15 pp., 2 figs., Oct. 1962.
- *C62-06. Publications of the Texas Water Commission. 36 pp., map, Oct. 1962.
- C63-01. Drainage Areas of Texas Streams, Trinity River Basin and Trinity-San Jacinto Coastal Area. 23 pp., 2 figs., Feb. 1963.
- C63-02. Texas Gulf Coastal Industrial Water Survey, by Wilbur Meier. 28 pp., 7 figs., Apr. 1963.
- C63-03. The Development of the Science of Hydrology, by P. B. Jones, G. D. Walker, R. W. Harden, and L. L. McDaniels. 37 pp., fig., Apr. 1963 (Oct. 1963).
- C63-04. Annotated Bibliography of Surface-Water Publications and Open-File Reports of the Texas Water Commission and U. S. Geological Survey for Texas through June 1962, by W. B. Mills. 41 pp., May 1963.
- C63-05. Summary of the Ground-Water Aquifers in the Rio Grande Basin, by R. C. Peckham. 20 pp., 3 figs., June 1963.
- *C63-06. Publications of the Texas Water Commission, as of August 31, 1963. 39 pp., map, Nov. 1963.
- C63-07. Drainage Areas of Texas Streams, San Antonio River Basin. 13 pp., 2 figs., Oct. 1963.
- C64-01. Water Levels and Chemical Analyses from Observation Wells in the Dell City Area, Hudspeth and Culberson Counties, Texas, 1948
 Through January 1964, by J. W. Dillard and W. R. Muse. 26 pp., 1 pl., Mar. 1964.
- *C64-02. Annotated Bibliography of Ground-Water Publications and Open-File Reports of the Texas Water Commission and U. S. Geological Survey for Texas through August 1963, by R. C. Baker and J. B. Brown. 89 pp., Dec. 1964.
- *C64-03. Publications of the Texas Water Commission as of December 31, 1964. 39 pp., index map, Dec. 1964.
- C65-01. Drainage Areas of Texas Streams, Coastal Areas Between the Brazos River and the Rio Grande. 16 pp., 2 figs., Apr. 1965.

[†] Published by the Texas Water Commission. See p. 42 for Water Development Board Circulars, those published after September 1, 1965.

^{*} Out of print. See Introduction.

MEMORANDUM REPORTS

- *MR 62-01. Ground-Water Conditions in the Vicinity of Burnet, Texas, by J. R. Mount. 65 pp., 9 pls., Feb. 1962.
- MR 62-02. Reconnaissance Survey of Salt Water Disposal in the Mexia, Negro Creek, and Cedar Creek Oil Fields, Limestone County, Texas, by S. C. Burnitt, H. D. Holloway, and J. T. Thornhill. 34 pp., 2 figs., 2 pls., May 1962.
- MR 63-01. Brazos River Basin Reservoir Studies, Progress Report, May 1962, Chemical Quality and Stratification of Belton, Whitney, and Possum Kingdom Reservoirs, by H. B. Mendieta and J. F. Blakey. 37 pp., 9 pls., Feb. 1963.
- *AR 63-02. Reconnaissance of Soil Damage and Ground-Water Quality, Fisher County, Texas, by S. C. Burnitt. 59 pp., 7 figs., 2 pls., Sept. 1963.
- MR 63-03. Investigation of Ground-Water Resources near Fredericksburg, Texas, by J. R. Mount. 119 pp., 8 figs., Nov. 1963.

LIMITED-DISTRIBUTION REPORTS

These reports were printed in small quantities for limited distribution. Their content is similar to that of the Memorandum Reports (MR).

- *LD-0162-MR. City of Hawkins, Wood County, Texas, Investigation of Ground-Water Contamination, by S. C. Burnitt. 28 pp., fig., 2 pls., Aug. 1962 (revised Mar. 1963).
- *LD-0262-MR. Henderson Oil Field Area, Rusk County, Texas, Investigation of Ground-Water Contamination, by S. C. Burnitt. 16 pp., 2 figs., 1 pl., Oct. 1962.
- *LD-0362-MR. City of Valera, Coleman County, Texas, Investigation of Ground-Water Contamination, by H. D. Holloway. 9 pp., fig., Nov. 1962.
- *LD-0163-MR. Bacteriological Pollution of Ground Water in the Big Spring Area, Howard County, Texas, by H. D. Holloway. 17 pp., 4 figs., June 1963.
- LD-0263-MR. Ground-Water Availability at Whitney, Hill County, Texas, by J. R. Mount. 17 pp., 4 figs., Dec. 1963.
- *LD-0164-MR. Definitions and Use of the Terms "Flood," "Floodflow," and "Baseflow," and Use of Discharge Hydrographic Analyses to Separate These Components of Streamflow, by L. L. McDaniels, G. D. Walker, and J. J. Vandertulip. 16 pp., Jan 1964.
- *LD-0264-MR. A Summary of Recreation Facilities at Major Reservoirs in Texas, by L. B. Seward. 20 pp., Jan. 1964. [Prepared for Governor's Statewide Water Recreation Study Committee]
- *LD-0364-MR. Investigation of Ground-Water Contamination in the Juliana and West Jud Oil Fields, Haskell and Stonewall Counties, Texas, by R. L. Crouch. 25 pp., 3 figs., 2 pls., Mar. 1964.

^{*} Out of print. See Introduction.

*LD-0464-MR. Investigation of Alleged Ground-Water Contamination, Tri-Rue and Ride Oil Fields, Scurry County, Texas, by R. L. Crouch. 23 pp., 5 figs., 1 pl., Mar. 1964.

*LD-0564-MR. Investigation of Ground-Water Contamination, Coleto Creek Oil Field, Victoria County, Texas, by J. T. Thornhill. 25 pp.,

11 figs., 1 pl., Mar. 1964.

LD-0664. Investigation of Alleged Ground-Water Contamination near Kilgore, Gregg County, Texas, by H. D. Holloway. 19 pp., 2 figs., 1 pl., Apr. 1964.

*LD-0764. Investigation of Ground-Water Contamination, P.H.D., Hackberry, and Storie Oil Fields, Garza County, Texas, by S. C. Burnitt and R. L. Crouch. 101 pp., 13 figs., 1 pl., June 1964.

*LD-0864. Investigation of Ground-Water Contamination by Cotton Seed Delinting Acid Waste, Terry County, Texas, by B. E. Fink. 29 pp., 6 figs., 1 pl., Oct. 1964.

*LD-0165. Manual of Computing and Modeling Techniques and Their Application to Hydrologic Studies, by J. R. Mount. 53 pp., Jan. 1965.

LD-0265. Investigation of Ground Water Contamination in the Vealmoor Oil Field, Howard and Borden Counties, Texas, by R. L. Crouch and S. C. Burnitt [Contains a design criterion for lined surface evaporation pits in the High Plains Region of Texas, by H. H. Porterfield]. 54 pp., 23 figs., 1 pl., Jan. 1965.

LD-0365. Investigation of Ground- and Surface-Water Contamination Near Harrold, Wilbarger County, Texas, by B. E. Fink. 22 pp., 5

figs., 1 pl., Feb. 1965.

PLANNING SERIES

The Texas Board of Water Engineers was directed by the Texas Water Planning Act of 1957 "To prepare and submit to the Legislature a state-wide report of the water resources of the State with a correlation and relationship of these resources and to make recommendations to the Legislature for the maximum development of the water resources of the State***." Two major planning reports were published by the Board of Water Engineers and the Water Commission in this series, and one brochure. See page 43 for the subsequent Planning Series of the Texas Water Development Board.

* Texas Water Resources Planning at the End of the Year 1958. 170 pp., 4 figs., 21 pl., Dec. 1958.

A progress report to the Fifty-sixth Legislature treating in broad outline availability, development, and use of ground and surface water resources, with projections of probable water needs and a preliminary review of the planning for the development of the surface waters of the State by river authorities, Federal Agencies, and other authorized governmental agencies.

A Plan for Meeting the 1980 Water Requirements of Texas. 228 pp., 7 figs., 25 pls., May 1961 (June 1963).

A report of the Fifty-seventh Legislature proposing development programs for each of the State's 14 principal river basins and adjoining coastal areas, with special attention to the needs of large population and industrial centers. The plan proposes construction by 1980 of 45 new reservoirs and enlargement of 2 others to supplement the 73 existing reservoirs and 14 under construction, in order to meet a projected annual water requirement of 6,547,500 acre-feet.

*Texas Water Planning--A State Responsibility. 24 pp., Oct. 1964.

A brochure, prepared at the request of Governor John Connally for public distribution, showing the State's responsibility for preparing a longer-range, more comprehensive State Water Plan than heretofore envisioned for Texas and outlining what is needed to accomplish such a plan.

^{*} Out of print. See Introduction.

The following reports on Texas water resource planning, prepared by or in cooperation with other agencies where indicated, were also made available in limited quantities for free distribution.

*Water Developments and Potentialities of the State of Texas. 220 pp., 38 pls., June 1958.

Prepared jointly by the Texas Board of Water Engineers, U. S. Corps of Engineers, U. S. Bureau of Reclamation, and U. S. Soil Conservation Service; published and submitted by Governor Price Daniel to Senator Lyndon B. Johnson, who caused it to be reproduced as Senate Document 111, 85th Congress, 2d Session.

*Views, Comments, and Recommendations of the Board of Water Engineers on the Proposed Report of the U. S. Study Commission-Texas--submitted to Governor Price Daniel, December 4, 1961. 26 pp.

Comments of State Agencies, Political Subdivisions (River Authorities & Conservation Districts), and Others on the Proposed Report of the U.S. Study Commission-Texas--which were submitted to the Board of Water Engineers by December 4, 1961. 98 pp., 1 pl.

^{*} Out of print. See Introduction.

MISCELLANEOUS UNNUMBERED PUBLICATIONS

(Alphabetized by county, city, area, or key subject word)

Letter suffixes appear with the sequential reference numbers in instances where additions to the listing have been made subsequent to initial alphabetizing and numbering. The number sequence is thus maintained and also the alphabetical arrangement; generally, the letter suffix does not indicate a subjective relationship between individual publications.

- * 1. Ground-Water Resources of the Area Southwest of Amarillo, Texas, by W. H. Alexander, Jr. and J. H. Dante. 45 pp., map, Sept. 1946.
- * 2. Artesian Water in the Elkhart Area, Southern Anderson County, Texas, by L. G. McMillion. 18 pp., 4 figs., Nov. 1956.
- * 3. Andrews County, Texas [Records of Wells, South Half], by S. F. Turner. 34 pp., map, Dec. 1937.
- * 4. Andrews County, Texas [Records of Wells]. 55 pp., map, May 1940.
- * 5. Aransas County, Texas [Records of Wells]. 47 pp., map, Apr. 1940 (July 1950).
- * 6. Armstrong County, Texas [Records of Wells]. 48 pp., 2 maps, Sept. 1940 (Oct. 1950).
- * 7. Ground-Water Resources of Atascosa County, Texas, Progress Report. 55 pp., 2 maps, Aug. 1945 (Apr. 1953).
- * 8. Austin County, Texas [Records of Wells]. 37 pp., map, Feb. 1938.
- * 9. Bailey County, Texas [Records of Wells, Northeast Part]. 17 pp., map, June 1936.
- *10. Bailey County, Texas [Records of Wells]. 53 pp., map, June 1937.
- *11. Ground-Water Resources of the Balmorhea Area in Western Texas, by W. N. White, H. S. Gale, and S. S. Nye. 102 pp., 2 figs., 1 pl., Feb. 1938.
- *12. Bee County, Texas [Records of Wells]. 31 pp., map, June 1940 (Apr. 1941).
- *13. Ground-Water Resources of Bexar County, Texas, by Penn Livingston. 240 pp., 2 figs., 2 pls., May 1947.
- *14. Blanco County, Texas [Records of Wells], by B. A. Barnes and J. C. Crumley. 56 pp., map, Jan. 1942.
- *15a. Brief of State Board of Water Engineers of Texas, in the matter of: Treaty between the United States of America and the Republic of Mexico respecting the division and diversion of waters of the lower Rio Grande between the two countries, by J. E. Sturrock. 115 pp., chart, Oct. 1938.
- *16. Ground-Water Resources of Borden County, Texas, by E. C. Ellis. 30 pp., 2 figs., Sept. 1949.
- *17. Brazoria County, Texas [Records of Wells West of the Brazos River].
 45 pp., 4 pls., Sept. 1937.
- *18. Brazoria County, Texas [Records of Wells East of the Brazos River], by S. F. Turner and Penn Livingston. 14 pp., 2 maps, Apr. 1939.
- *19. Ground-Water Resources of Brazoria County, Texas, by C. R. Follett. 104 pp., map, Nov. 1947.
- *20. Investigation of Contamination Complaint, Clemens Prison Farm, Brazoria County, Texas [Contamination Report No. 9], by R. C. Peckham. 10 pp., 4 pls., Aug. 1960.

^{*} Out of print. See Introduction.

- *20a. Quality of Water of Brazos River in Vicinity of Possum Kingdom Dam, Texas, by W. W. Hastings. 15 pp., Feb. 1944.
 - 21. Briscoe County, Texas [Records of Wells], by J. H. Dante. 26 pp., Sept. 1946 (Oct. 1950).
- *22. Brooks County, Texas [Records of Wells]. 64 pp., map, 1940.
- *23. Brown County, Texas [Records of Wells]. 26 pp., map, June 1938.
- *24. Ground Water in the Vicinity of Bryan and College Station, Texas, by S. F. Turner. 44 pp., 2 figs., 1 pl., Jan. 1938 (July 1951).
- *25. Ground Water Supply of Bryan, Texas, by B. A. Barnes, C. P. Follett, and R. W. Sundstrom. 41 pp., 8 figs., 1 pl., Aug. 1944 (Aug. 1951).
- *26. Burleson County, Texas [Records of Wells]. 47 pp., map, Aug. 1937.
- *27. Geology and Ground-Water Resources of Caldwell County, Texas, by W. C. Rasmussen. 62 pp., 2 pls., May 1947.
- *28. Calhoun County, Texas [Records of Wells]. 71 pp., map, May 1941.
- *29. Callahan County, Texas [Records of Wells]. 44 pp., map, Nov. 1940.
- *30. Camp, Franklin, and Titus Counties, Texas [Records of Wells]. 42 pp., map, Feb. 1943 (Apr. 1950).
- *31. Results of Pumping Tests of Wells at Camp Hood, Texas, by W. F. Guyton and W. O. George. 31 pp., 4 figs., Jan. 1943.
- *32. Carson County, Texas [Records of Wells]. 51 pp., map, Apr. 1939.
- *33. Cass County, Texas [Records of Wells], by C. R. Follett and W. N. White. 44 pp., 1 fig., map, Mar. 1942.
- *34. Castro County, Texas [Records of Wells], by L. J. Ruman, J. W. Lang, and W. L. Broadhurst. 61 pp., map, Dec. 1939.
- *35. Chambers County, Texas [Records of Wells]. 97 pp., 2 maps, Mar. 1942.
- *36. Chemical Composition of Texas Surface Waters, 1938-1944, by W. W. Hastings and J. H. Rowley. 170 pp., Mar. 1945.
- *37. Chemical Composition of Texas Surface Waters, 1938-1945, by W. W. Hastings and J. H. Rowley. 235 pp., Sept. 1946.
- *38. Chemical Composition of Texas Surface Waters, 1946, by W. W. Hastings and Burdge Irelan. 43 pp., July 1947.
- *39. Chemical Composition of Texas Surface Waters, 1947, by Burdge Irelan and J. R. Avrett. 58 pp., Sept. 1948.
- *40. Chemical Composition of Texas Surface Waters, 1948, by Burdge Irelan, D. E. Weaver, and J. R. Avrett. 61 pp., June 1949.
- *41. Chemical Composition of Texas Surface Waters, 1949. 72 pp., Oct. 1950.
- *42. Chemical Composition of Texas Surface Waters, 1950. 107 pp., Mar. 1952.
- *43. Chemical Composition of Texas Surface Waters, 1951. 66 pp., Dec. 1954.
- *44. Chemical Composition of Texas Surface Waters, 1952. 64 pp., Feb. 1956.
- *45. Chemical Composition of Texas Surface Waters, 1953. 63 pp., July 1956.
- *46. Chemical Composition of Texas Surface Waters, 1954. 63 pp., Dec. 1956.
- *47. Chemical Composition of Texas Surface Waters, 1955. 54 pp., July 1957.
- 48. Review of Chemical Quality-of-Water Data Collection Program in the Brazos River Basin. 11 pp., 1 pl., Jan. 1961.
- *49. Cherokee County, Texas [Records of Wells]. 105 pp., map, Dec. 1936.
- *50. Childress County, Texas [Records of Wells], by W. O. George and C. V. Foster. 39 pp., map, May 1942.
- *55. Coleman County, Texas [Records of Wells]. 65 pp., map, Mar. 1938.
- 56. Collingsworth County, Texas [Records of Wells]. 63 pp., map, Apr. 1939.
- 57. Colorado County, Texas [Records of Wells]. 25 pp., map, Mar. 1938.
- *58. Comal County, Texas [Records of Wells]. 42 pp., map, Aug. 1937.

- *59. Geology and Ground Water Resources of Comal County, Texas, by W. O. George, W. W. Hastings, and S. D. Breeding. 147 pp., 7 figs., 5 pls., Feb. 1947.
- *59a. Coastal Area Water Conference at Houston, Texas, October 20, 1948 [Compilation of Papers Presented]. 72 pp., 1948.
- *59b. South Texas Water Conference at Corpus Christi, Texas, August 13, 1948 [Compilation of Papers Presented]. 89 pp., 1948.
- *59c. West Texas Water Conference at Big Spring, Texas. 67 pp., Jan. 1948.
- *59d. East Texas Water Conference at Tyler, Texas. 93 pp., May 1948.
- *59e. Central Texas Water Conference at Waco, Texas. 94 pp., map, July 1948.
- *60. Underground Water Conservation Districts in Texas, by F. A. Rayner and L. G. McMillion [preliminary copies, subject to revision]. 66 pp., 5 figs., Aug. 1960.
- *61. Water Requirements for Certain Irrigated Crops in Texas, by R. C. Garrett. 12 pp., 1 fig., Aug. 1951.
- *62. Crosby County, Texas [Records of Wells]. 56 pp., map, Aug. 1939.
- *63. Memorandum on Ground-Water Resources in the Vicinity of Crowell, Texas, by W. O. George and C. E. Johnson. 33 pp., 5 figs., May 1941.
- 64. Dallam County, Texas [Records of Wells]. 49 pp., map, Aug. 1937 (Nov. 1953).
- *65. Records of Wells Producing Water from the Travis Peak Formation in the Dallas Area, Texas, by Chris Gard. 13 pp., 3 figs., Jan. 1957.
- *66. Dallas County, Texas [Records of Wells], by J. C. Cumley. 107 pp., 2 pls., Dec. 1943 (Oct. 1950).
- *67. Dawson County, Texas [Records of Wells], by J. C. Cumley. 41 pp., map, Dec. 1938.
- *68. Deaf Smith County, Texas [Records of Wells], by J. W. Lang and C. R. Follett. 53 pp., map, Nov. 1938.
- *69. Deaf Smith County, Texas [Records of Wells], by W. H. Alexander, Jr. 85 pp., map, Oct. 1946.
- *72. DeWitt County, Texas [Records of Wells]. 44 pp., map, June 1938.
- *73. Donley County, Texas [Records of Wells]. 45 pp., map, June 1942.
- *74. The Influence of Natural Depletion of River Flow Upon the Quantity of Water Available for Diversion. 15 pp., 6 figs., June 1951.
- *75. Occurrence of Ground Water in the Palangana Brine Field, Duval County, Texas, by A. M. Austin. 12 pp., 2 pls., Apr. 1959.
- *76. Eastland County, Texas [Records of Wells]. 59 pp., map, Dec. 1937.
- *77. Ector County, Texas [Records of Wells]. 34 pp., map, Aug. 1937.
- *78. Edwards County, Texas [Records of Wells]. 30 pp., map, July 1939.
- 79. Ground-Water Resources of the El Paso Area, Texas, Progress Report No. 6, by R. A. Scalapino and Burdge Irelan. 25 pp., 10 figs., Oct. 1949.
- *80. Fayette County, Texas [Records of Wells]. 53 pp., map, Feb. 1943.
- *82. Floyd County, Texas [Records of Wells], by W. L. Broadhurst, J. W. Lang, and G. H. Shafer. 50 pp., map, June 1938.
- *83. Floyd County, Texas [Records of Wells], by C. R. Follett and J. H. Dante. 103 pp., map, Apr. 1946.
- 84. Foard County, Texas [Records of Wells]. 61 pp., map, May 1936.
- *85. Fort Bend County, Texas [Records of Wells, West of the Brazos River]. 52 pp., 5 pls., Mar. 1937.
- *86. Fort Bend County, Texas [Records of Wells, East of the Brazos River], by Penn Livingston and S. F. Turner. 13 pp., map, Apr. 1939.

- * 87. Ground Water Resources of Fort Worth and Vicinity, Texas, by W. O. George and N. A. Rose. 25 pp., map, Sept. 1942.
- * 88. Freestone County, Texas [Records of Wells]. 87 pp., map, June 1937 (May 1950).
- * 89. Gaines County, Texas [Records of Wells], by G. H. Cromack. 27 pp., map, Feb. 1946 (Oct. 1950).
- * 90. Report of Preliminary Investigation of the Occurrence of Ground Water in the Trinity Group near Gainesville, Cooke County, Texas, by R. W. Harden. 26 pp., 6 figs., 5 pls., Oct. 1960.
- * 91. Galveston County, Texas [Records of Wells], by Penn Livingston and S. F. Turner. 29 pp., map, Apr. 1939.
- * 92. Galveston County, Texas [Records of Wells], by B. A. Barnes. 157 pp., map. Oct. 1941.
- * 93. Gillespie County, Texas [Records of Wells]. 51 pp., 5 pls., June 1937.
 - 94. Glasscock County, Texas [Records of Wells]. 50 pp., map, Nov. 1937.
- * 95. Gonzales County, Texas [Records of Wells]. 59 pp., map, May 1939.
- * 96. Ground Water in the Greenville Area, Hunt County, Texas, by N. A. Rose. 8 pp., map, June 1945.
- * 97. Gregg County, Texas [Records of Wells]. 93 pp., map, Feb. 1937.
- * 98. Gregg County, Texas [Records of Wells]. 35 pp., map, Apr. 1943.
 - 99. Water Resources of Gregg County, Texas, by W. L. Broadhurst and S. D. Breeding. 51 pp., 1 fig., map, Sept. 1945.
- *100. Grimes County, Texas [Records of Wells], by S. F. Turner. 6 pp., Apr. 1939.
- *101. Grimes County, Texas [Records of Wells]. 40 pp., map, Mar. 1943.
- *102. Estimated Use of Ground Water in Watersheds of Texas. 15 pp., map, Jan. 1957.
- *103. Guadalupe County, Texas [Records of Wells]. 67 pp., map, Oct. 1937.
- *104. Hale County, Texas [Records of Wells], by W. L. Broadhurst, C. R. Follett, J. W. Lang, B. G. Brigance, and G. H. Shafer. 73 pp., map, Apr. 1938.
- *105. Hale County, Texas [Records of Wells], by R. B. Merritt and C. R. Follett. 179 pp., map, July 1946.
- *106. Hansford County, Texas [Records of Wells]. 61 pp., map, Sept. 1936.
- 107. Hardeman County, Texas [Records of Wells]. 82 pp., 1 fig., Oct. 1936 (Oct. 1950).
- *108. Hardin County, Texas [Records of Wells]. 36 pp., map, Dec. 1942 (June 1950).
- *109. Harris County, Texas [Records of Wells], by Penn Livingston and S. F. Turner. 100 pp., Apr. 1939.
- *110. Harrison County, Texas, Water Resources, by W. L. Broadhurst and S. D. Breeding. 55 pp., 2 figs., map, May 1943.
- *111. Water Resources of Harrison County, Texas, by W. L. Broadhurst and S. D. Breeding. 58 pp., 2 figs., map, Sept. 1943.
- *112. Harrison County, Texas [Records of Wells]. 43 pp., 2 figs., map, Dec. 1942.
- *113. Hartley County, Texas [Records of Wells]. 43 pp., map, July 1938.
- *114. Hays County, Texas [Records of Wells], by B. A. Barnes. 31 pp., map, Nov. 1938.
- *115. Henderson County, Texas [Records of Wells]. 113 pp., 9 pls., Sept. 1936.
- *116. Hidalgo County, Texas [Records of Wells], by J. T. Lonsdale and S. S. Nye. 71 pp., map, Sept. 1938.
- *117. Hidalgo County, Texas [Records of Wells]. 103 pp., map, May 1941.

- *117a. Ground Water in the Linn District, North-Central Hidalgo County, Texas, by W. O. George. 8 pp., June 1947.
- 118. Occurrence and Development of Ground Water in the Linn-Faysville Area, Hidalgo County, Texas, by C. R. Follett, W. N. White, and Burdge Irelan. 53 pp., 1 fig., Sept. 1949 (June 1955).
- *119. Ground Water in the High Plains in Texas, by W. N. White, W. L. Broadhurst, and J. W. Lang. 59 pp., 12 figs., Dec. 1940.
- *120. Progress Report on Ground Water in the High Plains in Texas, by W. H. Alexander, Jr., W. L. Broadhurst, and W. N. White. 35 pp., 12 figs., Apr. 1943.
- *121. Progress Report on Ground Water in the High Plains in Texas, by W. L. Broadhurst and W. H. Alexander, Jr. 20 pp., 7 figs., May 1944.
- *122. Ground Water in High Plains of Texas, Progress Report No. 5, by W. H. Alexander, Jr., and J. W. Lang. 41 pp., 11 figs., May 1945.
- *123. Ground Water in High Plains in Texas, Progress Report No. 6, by W. L. Broadhurst. 44 pp., 10 figs., Nov. 1946 (with addendum, Jan. 1947).
- 124. Cost of Pumping Water for Irrigation, Texas High Plains: Field Investigations--1947 Irrigation Season, by W. F. Hughes. 28 pp., 3 figs., Aug. 1951 (Feb. 1952).
- *125. Geology and Ground Water in the Irrigated Region of the Southern High Plains in Texas, Progress Report No. 7, by J. R. Barnes, W. C. Ellis, E. R. Leggat, R. A. Scalapino, W. O. George, and Burdge Irelan. 56 pp., 32 figs., 7 pls., map, Mar. 1949 (May 1950).
- *126. Hockley County, Texas [Records of Wells], by C. B. Mueller, J. W. Lang, and W. L. Broadhurst. 73 pp., map, May 1940.
- *127. Hopkins County, Texas [Records of Wells]. 18 pp., map, Mar. 1943 (Apr. 1950).
- 128. Progress Report on the Ground-Water Resources of the Houston District, Texas, by W. N. White, S. F. Turner, and Penn Livingston. 64 pp., 5 charts, 2 maps, Mar. 1937 (with postscript, June 1937).
- 129. Progress Report on the Ground-Water Resources of the Houston District, Texas, by W. N. White. 8 pp., map, July 1938.
- *130. Ground-Water Resources of the Houston-Galveston Area and Adjacent Region, Texas, by W. N. White, Penn Livingston, and S. F. Turner. 304 pp., 12 maps, 1939.
- 131. Progress Report on the Ground-Water Resources of the Houston District, Texas, by W. N. White. 18 pp., Mar. 1939.
- 132. Progress Report on the Ground-Water Resources of the Houston District, by W. N. White, N. A. Rose, and W. F. Guyton. 47 pp., 10 figs., Nov. 1940.
- *133. Ground-Water Resources of the Houston District; Progress Report with Records of Wells, Pumpage, Water Level Fluctuations in Wells, and Well Water Analyses; Harris County and Adjoining Parts of Fort Bend and Waller Counties, Texas, by W. N. White, N. A. Rose, and W. F. Guyton. 191 pp., 10 figs., Jan. 1942.
- *134. Progress Report on the Ground-Water Resources of the Houston District, by W. N. White, N. A. Rose, and W. F. Guyton. 33 pp., 8 figs., Jan. 1942.
- *135. Pump Settings and Pumping Levels in Houston District, Texas, by N. A. Rose and W. T. Stuart. 25 pp., May 1943.
- *136. Exploratory Water-Well Drilling in the Houston District, Texas, by N. A. Rose, W. N. White, and Penn Livingston. 44 pp., 10 figs., June 1943.

- *137. Progress Report on the Ground-Water Resources of the Houston District, Texas, by N. A. Rose and W. H. Alexander, Jr. 40 pp., 12 figs., Nov. 1944.
- *138. Ground-Water Resources of the Houston District, Texas, Progress Report for 1946, with Section on Results of Pumping Tests at New Southwest Pumping Plant, by J. W. Lang and R. W. Sundstrom. 51 pp., 14 figs., Dec. 1946.
- *139. Memorandum on Multiple-Step Drawdown Tests, Southwest Well Field, Houston, Texas, February 1949, by M. I. Borabaugh. 14 pp., 4 figs., Sept. 1949 (Aug. 1951).
- *140. Howard County, Texas [Records of Wells]. 97 pp., map, Apr. 1937.
- *142. Irion County, Texas [Records of Wells]. 41 pp., 2 maps, June 1941 (Mar. 1950).
- *143. Chemical Quality Standards for Irrigation Waters. 7 pp., 1 fig., Oct. 1956.
- *143a. General and Special Irrigation Laws of the State of Texas. 103 pp., Dec. 1920.
- *144. Jackson County, Texas [Records of Wells], by C. R. Follett and J. C. Cumley. 45 pp., map, Feb. 1943.
- *145. Jasper and Newton Counties, Texas [Records of Wells]. 53 pp., map, Dec. 1942.
- *146. Jefferson County, Texas, Water Well Data. 69 pp., 2 maps, Apr. 1942.
- *147. Northern Part of Jim Hogg County, Texas [Records of Wells]. 16 pp., map, 1940.
- *148. Jim Wells County, Texas [Records of Wells]. 56 pp., map, 1940.
- *149. Reconnaissance Report on Alleged Contamination of California Creek Near Avoca, Jones County, Texas [Contamination Report No. 5], by V. M. Shamburger, Jr. 15 pp., 1 fig., Dec. 1958.
- *150. A Reconnaissance of Alleged Salt-Contamination of Soils Near Stamford, Jones County, Texas [Contamination Report No. 6], by V. M. Shamburger, Jr. 9 pp., 1 fig., Jan. 1960.
- *151. Karnes County, Texas [Records of Wells]. 74 pp., map, Oct. 1937.
- *152. Kendall County, Texas [Records of Wells]. 50 pp., 2 maps, Aug. 1940.
- *153. Kenedy County, Texas [Records of Wells]. 57 pp., map, 1940.
- *154. Kinney County, Texas [Records of Wells]. 38 pp., map, 1940.
 - 155. Knox County, Texas [Records of Wells]. 60 pp., map, Nov. 1937.
- *156. Investigation of Contamination Complaint in South-Central Knox County, Texas [Contamination Report No. 7], by D. C. Draper. 9 pp., 4 pls., Jan. 1960.
- *157. Lamb County, Texas [Records of Wells]. 34 pp., map, Jan. 1938.
- *158. Lavaca County, Texas [Records of Wells]. 62 pp., map, June 1936 (Mar. 1950).
- *159. Lee County, Texas [Records of Wells]. 29 pp., map, Nov. 1937 (Feb. 1954).
- *160. Leon County, Texas [Records of Wells]. 75 pp., map, Oct. 1937 (Mar. 1950).
- *161. Ground-Water Resources of Liberty County, Texas, by W. H. Alexander, Jr. and S. D. Breeding. 73 pp., 4 figs., pl., Oct. 1945 (Nov. 1951).
- *162. Live Oak County, Texas [Records of Wells]. 16 pp., map, 1940 (Dec. 1953).
- *163. A Reconnaissance Investigation of Alleged Contamination of Irrigation Wells Near Lockett, Wilbarger County [Contamination Report No. 8], by Jack Stearman. 12 pp., 4 figs., Mar. 1960.

- 164. Duty of Water on the Lower Rio Grande Valley, Season 1914-1920, by R. G. Hemphill. 52 pp., 12 figs., Nov. 1920 (Oct. 1948).
- *165. WPA Proj. 1759-Water Table Survey in the Lower Rio Grande Valley, Part 9, Sec. 1--Cameron County W.I.D. No. 6. 145 pp., 1937.
- *166. WPA Proj. 1759-Water Table Survey in the Lower Rio Grande Valley, Part 8--Cameron County W.I.D. No. 1 and Cameron County W.I.D. No. 15. 119 pp., 1937.
- *167. WPA Proj. 1759-Water Table Survey in the Lower Rio Grande Valley, Part 7, Sec. 2--Hidalgo and Cameron Counties W.C. & I.D. No. 9. 129 pp., 1937.
- *168. WPA Proj. 1759-Water Table Survey in the Lower Rio Grande Valley, Part 7, Sec. 1--Hidalgo and Cameron Counties W.C. & I.D. No. 9. 125 pp., 1937.
- *169. WPA Proj. 1759-Water Table Survey in the Lower Rio Grande Valley, Part 6--Cameron County W.C. & I.D. No. 5. 193 pp., 1937.
- *170. WPA Proj. 1759-Water Table Survey in the Lower Rio Grande Valley, Part 5--Hidalgo County W.I.D. No. 2. 21 pp., 1937.
- *171. WPA Proj. 1759-Water Table Survey in the Lower Rio Grande Valley, Part 4--LaFeria W.C. & I.D. Cameron County No. 3. 47 pp., 1937.
- *172. WPA Proj. 1759-Water Table Survey in the Lower Rio Grande Valley, Part 3--Donna Irrigation District, Hidalgo County No. 1. 91 pp., 1937.
- *173. WPA Proj. 1759-Water Table Survey in the Lower Rio Grande Valley, Part 2--Cameron County W.I.D. No. 2. 144 pp., 1937.
- *174. WPA Proj. 1759-Water Table Survey in the Lower Rio Grande Valley, Part 1--Willacy County, Texas. 199 pp., 1937.
- *1/5. Lubbock County, Texas [Records of Wells]. 50 pp., map, Oct. 1937.
- *176. Lubbock County, Texas [Records of Wells]. 128 pp., map, Apr. 1945.
- *177. Water Resources of the Lubbock District, Texas, by J. W. Lang and Trigg Twichell. 168 pp., 9 figs., 2 pls., July 1945 (Sept. 1953).
- *179. Marion County, Texas [Records of Wells]. 18 pp., 1 fig., map, Feb. 1943.
- *180. Water Resources of Marion County, Texas, by W. L. Broadhurst and S. D. Breeding. 34 pp., 3 figs., map, Sept. 1943.
- *181. Martin County, Texas [Records of Wells]. 84 pp., map, Dec. 1936.
- *182. Mason County, Texas [Records of Wells]. 50 pp., 2 pls., July 1940 (May 1950).
- *183. Matagorda County, Texas [Records of Wells]. 32 pp., map, May 1944.
- *184. Ground-Water Resources of Matagorda County, Texas, by R. W. Sundstrom, G. H. Cromack, and N. N. West. 44 pp., 2 figs., Apr. 1949.
- *185. Memorandum Report of Mathematical Method of Comparing Chemical Analyses, by F. A. Rayner. 13 pp., Apr. 1960.
- *186. Ground-Water Conditions in the Memphis Area, Texas, by J. W. Lang. 45 pp., 4 figs., June 1943 (July 1950).
- *187. Midland County, Texas [Records of Wells]. 42 pp., map, Jan. 1938.
- *188. Milam County, Texas [Records of Wells]. 58 pp., map, Mar. 1937 (May 1950).
- 189. Memorandum on Ground-Water Irrigation in Mitchell County, Texas, by O. C. Dale and W. L. Broadhurst. 14 pp., 1 fig., July 1953.
- *190. Ground-Water Resources in the Vicinity of Nocona, Montague County, Texas, by W. L. Broadhurst and C. R. Follett. 16 pp., 1 fig., Dec. 1944.
- 191. Montgomery County, Texas [Records of Wells], by Penn Livingston. 15 pp., map, Apr. 1939 (Apr. 1953).

*192. Montgomery County, Texas [Records of Wells]. 31 pp., 2 charts, map, Apr. 1943. 193. Pumping Costs, Selected Pumping Plants in Moore and Hansford Counties, Texas, by W. F. Hughes. 8 pp., Mar. 1955. *194. Morris County, Texas [Records of Wells], by C. R. Follett. 20 pp., map, June 1942. *195. Nacogdoches County, Texas [Records of Wells]. 54 pp., map, Feb. 1937 (July 1950). 196. Ground Water in Northwestern Nolan County, Texas [Records of Wells], by D. B. Knowles. 9 pp., 1 fig., June 1947 (Aug. 1953). *197. Nueces County, Texas [Records of Wells], by W. A. Lynch. 29 pp., map, 1934 (Oct. 1950). *198. Ochiltree County, Texas [Records of Wells]. 45 pp., map, June 1939 (Mar. 1952). *199. Oldham County, Texas [Records of Wells]. 51 pp., map, Nov. 1938. *200. Orange County, Texas, Water Wells, by Penn Livingston and G. H. Cromack. 44 pp., map, Mar. 1942. *201. A Review of the Proposed Sunday Canyon Reservoir Project, Palo Duro State Park, Texas [Prepared for the Texas State Parks Board]. 35 pp., 9 figs., Oct. 1961. 202. Panola County, Texas [Records of Wells]. 46 pp., map, Apr. 1938. *203. Parmer County, Texas [Records of Wells]. 46 pp., map, Apr. 1938. *208. Records of Wells and Springs in Northern Pecos County, Texas, by J. H. Dante. 89 pp., 1 pl., July 1947. *209. Reconnaissance of Ground-Water Development in the Fort Stockton Area, Pecos County, Texas, by G. L. Audsley. 70 pp., 4 figs., 1 pl., Sept. 1956. *209a. Water Resources of the Pecos River Basin. Volume I [Pecos River Joint Investigation -- Part III, Report B, Geology and Ground Water, by staff of the U.S. Geological Survey], 99 pp., 6 figs., 7 pls., Mar. 1941; Volume II [Records of Wells], by P. E. Dennis and J. W. Lang, 177 pp., 1 pl., Mar. 1941; Volume III [Records of Auger Holes], by P. E. Dennis and J. W. Lang, 198 pp., 2 figs., 2 pls., Feb. 1941. *210. Reconnaissance Report of the Bishkin-Meyers Well Near Pierce, Wharton County, Texas [Contamination Report No. 4], by V. M. Shamburger, Jr. 15 pp., 3 figs., Dec. 1958. *211. Potter County, Texas [Records of Wells]. 53 pp., map, Jan. 1938. *212. Ground-Water Conditions in Premont-LaGloria-Falfurrias District, Texas, by G. H. Cromack. 15 pp., May 1944 (June 1951). *213. Public Water Supplies in Central and North-central Texas, by R. W. Sundstrom, W. L. Broadhurst, and Mrs. B. C. Dwyer. 250 pp., map, July 1947. *214. Public Water Supplies in Eastern Texas, by R. W. Sundstrom, W. W. Hastings, and W. L. Broadhurst. Volume I, 250 pp., Feb. 1945; Volume II, 229 pp., Feb. 1945. *215. Public Water Supplies in Southern Texas, by W. L. Broadhurst, R. W. Sundstrom, and J. H. Rowley. 190 pp., July 1946. 216. Public Water Supplies in Western Texas, by W. L. Broadhurst, R. W. Sundstrom, and D. E. Weaver. 284 pp., June 1949. *217. List of Ground Water Publications [Board of Water Engineers and U. S. Geological Survey]. 22 pp., Feb. 1954. *218. List of Ground Water Publications [Board of Water Engineers and U. S. Geological Survey, with list of open-file reports]. 57 pp., Nov. 1955. - 27 -

- *219. List of Ground-Water Publications [Board of Water Engineers and U. S. Geological Survey, with list of open-file reports]. 88 pp., July 1957.
- *220. List of Publications [Board of Water Engineers]. 23 pp., May 1960 (Revised Dec. 1960).
- *221. List of Available Publications [Board of Water Engineers]. 17 pp., June 1961.
- *223. Rains County, Texas [Records of Wells]. 14 pp., map, Feb. 1943 (May 1950).
- *224. Randall County, Texas [Records of Wells]. 32 pp., map, Feb. 1938.
- 226. Preliminary Report on the Geology and Ground-Water Resources of Reeves County, Texas, by D. B. Knowles and J. W. Lang. 92 pp., 1 fig., 2 pls., July 1947 (June 1950, Dec. 1952).
- *227. Refugio County, Texas [Records of Wells]. 46 pp., 5 maps, June 1936.
- 228. Refugio County and Part of Goliad County, Texas [Records of Wells]. 92 pp., 2 pls., June 1938 (May 1953).
- *231. Roberts County, Texas [Records of Wells]. 65 pp., 2 maps, Nov. 1940.
- *232. Robertson County, Texas [Records of Wells]. 62 pp., map, Feb. 1942.
- *236. Reconnaissance of Water Well Pollution and the Occurrence of Shallow Ground Water, Runnels County, Texas, by V. M. Shamburger, Jr. 30 pp., 2 figs., Mar. 1959 (Aug. 1962).
- *236a. Water Supply in the Sandflat Area and Adjacent Territory in Rusk, Nacogdoches and Shelby Counties, Texas, by W. L. Broadhurst and Trigg Twichell. 34 pp., 1 fig., 1 pl., Apr. 1942.
- *237. Rusk County, Texas [Records of Wells]. 87 pp., map, Sept. 1937.
- *238. Rusk County, Texas [Records of Wells, Northwestern Part]. 58 pp., Sept. 1943.
- *239. Sabine and San Augustine Counties, Texas [Records of Wells]. 43 pp., 2 maps, Apr. 1943.
- *240. A Few Interesting Facts Regarding The Natural Flow From Artesian Well 4 Owned By The San Antonio Public Service Company, San Antonio, Texas, by P. P. Livingston. 10 pp., map, June 1942 (July 1951).
- *241. Ground-Water Resources of San Jacinto County, Texas, by W. H. Alexander, Jr. 34 pp., 2 figs., 1 pl., Feb. 1947.
- *242. San Patricio County, Texas [Records of Wells]. 64 pp., 2 pls., Oct. 1939.
- *243. San Saba County, Texas [Records of Wells]. 50 pp., map, Aug. 1939.
- *244. Water Supply for the City of San Saba, Texas, by W. O. George. 10 pp., June 1944.
- *245. Scurry County, Texas [Records of Wells, Snyder Area and Southeastern Part]. 34 pp., 2 figs., Oct. 1946.
- *246. Seepage Losses from Canals in Texas. 103 pp., 6 figs., July 1946.
- 247. Shelby County, Texas [Records of Wells]. 33 pp., map, Mar. 1938.
- *248. Memorandum Report of Preliminary Ground-Water Investigation of Shelby County, Texas, by J. W. Dillard. 9 pp., 4 figs., May 1960.
- *249. Ground-Water Resources at Sherman, Texas, by Penn Livingston. 21 pp., 2 figs., 1 pl., Nov. 1945.
- *250. Investigation of Salt Water Contamination in a Woodbine Well Near Sherman, Grayson County, Texas [Contamination Report No. 10], by J. W. White. 12 pp., 2 figs., Apr. 1961.
- *251. The Silt Load of Texas Streams (Progress Report as of Sept. 30, 1939), compiled by D. W. Bloodgood and A. C. Cook. 102 pp., map, Sept. 1940 (Dec. 1955).

*252. The Silt Load of Texas Streams -- Part II (A Progress Report as of October 1, 1939 to September 30, 1940), compiled by D. W. Bloodgood and A. A. Meador. 24 pp., Dec. 1941.

*253. The Silt Load of Texas Streams--Part III (A Progress Report as of October 1, 1940 to September 30, 1941), compiled by D. W. Bloodgood

and A. A. Meador. 25 pp., Aug. 1942.

*254. The Silt Load of Texas Streams -- Part IV (A Progress Report as of October 1, 1941 to September 30, 1942), compiled by D. W. Bloodgood and A. A. Meador. 44 pp., May 1943.

*255. The Silt Load of Texas Streams -- Part V (A Progress Report as of October 1, 1942 to September 30, 1943), compiled by D. W. Bloodgood

and A. A. Meador. 51 pp., 1 fig., map, May 1944.

*256. The Silt Load of Texas Streams, Part VI (A Progress Report as of October 1, 1943 to September 30, 1944), compiled by D. W. Bloodgood and A. A. Meador. 51 pp., 1 fig., map, Dec. 1945.

*257. The Silt Load of Texas Streams, Part VII (A Progress Report as of October 1, 1944 to September 30, 1945), compiled by D. W. Bloodgood

and A. A. Meador. 62 pp., 1 fig., map, Sept. 1946.

*258. The Silt Load of Texas Streams, Part VIII (A Progress Report as of October 1, 1945 to September 30, 1946), compiled by D. W. Bloodgood and I. M. Stout. 60 pp., 1 fig., map, July 1947.

*259. The Silt Load of Texas Streams, Part IX (A Progress Report as of October 1, 1946 to September 30, 1947), compiled by D. W. Bloodgood

and Ivan Stout. 58 pp., map, Aug. 1948.

*260. Progress Report No. 10 of Silt Load of Texas Streams (1947-1948), by D. W. Bloodgood. 63 pp., map, Aug. 1949.

*261. Progress Report No. 11 of Silt Load of Texas Streams (1948-1949), by D. W. Bloodgood. 63 pp., map, Aug. 1950.


*262. Progress Report No. 12 of Silt Load of Texas Streams (1949-1950), by D. W. Bloodgood and J. E. Mortensen. 63 pp., map, Aug. 1951. 263. Progress Report No. 13 of Silt Load of Texas Streams (1950-1951), by

D. W. Bloodgood and J. E. Mortensen. 55 pp., map, Aug. 1952.

- *264. Fourteenth Annual Report of the Silt Load of Texas Streams, 1951-1952, and A Summary of Silt Studies Made in Texas, by D. W. Bloodgood and J. E. Mortensen. 95 pp., map, Aug. 1953.
 - 265. Fifteenth Annual Report of the Silt Load of Texas Streams for Water Year, 1952-1953, by D. W. Bloodgood. 61 pp., Oct. 1954.
- *266. Sixteenth Annual Report of the Silt Load of Texas Streams for Water Year, 1953-54, by D. W. Bloodgood. 61 pp., map, Oct. 1955.
- 267. Smith County, Texas [Records of Wells]. 68 pp., map, Sept. 1937.
- *268. A Study of the Movement of Moisture in Soils, by W. L. Rockwell. 52 pp., 19 figs., Oct. 1948 [3rd Ed.].
- *269. A Report on Model Spillway Studies. 26 pp., 11 figs., Sept. 1954.
- *270. Stephens County, Texas [Records of Wells]. 38 pp., map. June 1937.
- *271. Sterling County, Texas [Records of Wells], by W. O. George and J. C. Dalgarn. 60 pp., 2 maps, May 1942 (June 1950).
- *272. Surface Water Reservoirs of Texas. 59 pp., Dec. 1956.
- *273. An Inventory of the Surface Water Resources of Texas, by R. L. Lowry. 63 pp., 23 figs., Aug. 1956.
- *274. Swisher County, Texas [Records of Wells], by C. R. Follett. 36 pp., map, Apr. 1938.
- *275. Swisher County, Texas [Records of Wells]. 92 pp., May 1946.
- *276. Taylor County, Texas [Records of Wells], by H. A. Smith. 38 pp., map, Jan. 1940.

- *277. Terry County, Texas [Records of Wells], by G. H. Cromack. 29 pp., Nov. 1944.
- 278. Texas Floods, April-May-June 1957. 118 pp., 18 figs., Oct. 1957.
- *279. Tom Green County, Texas [Records of Wells]. 82 pp., 2 pls., Sept. 1941.
- *280. Results of Pumping Test of Municipal Wells at Tyler, Texas, by W. L. Broadhurst. 32 pp., 3 figs., Oct. 1944.
- *281. Survey of Underground Waters of Texas, by W. N. White and O. E. Meinzer. 34 pp., 3 maps, Feb. 1931.
- *282. Travis County, Texas [Records of Wells]. 102 pp., map, Aug. 1941.
- *282a. The Unit Hydrograph-Its Construction and Uses, by R. C. Garrett and A. H. Woolverton. 21 pp., 11 figs., Aug. 1951.
- *283. Upshur County, Texas [Records of Wells]. 16 pp., map, Dec. 1942.
- *284. Relationship of Ground Water to the Discharge of the Leona River in Uvalde and Zavala Counties, Texas, by Penn Livingston. 81 pp., 4 figs., 2 pls., Apr. 1947.
- *285. Val Verde County, Texas [Records of Wells]. 51 pp., map, Mar. 1940 (Mar. 1950).
- *286. Ground Water Resources in the Vicinity of Vernon, Texas, by C. R. Follett, R. W. Sundstrom, and W. N. White. 46 pp., map, Feb. 1944.
- *287. Victoria County, Texas [Records of Wells]. 34 pp., map, 1940 (May 1953).
- *288. Results of Tests on Wells at Waco, Texas, by W. O. George and B. A. Barnes. 22 pp., 2 figs., Apr. 1945 (revised Aug. 1945, reprinted Dec. 1952).
- *289. Waller County, Texas [Records of Wells], by S. F. Turner and Penn Livingston. 22 pp., map, Apr. 1939.
- *290. Washington County, Texas [Records of Wells]. 47 pp., map, Apr. 1943.
- *291. Report to Water Resources Committee. 104 pp., Apr. 1954.
- *292. Results of Pumping Tests on the City Wells at Waxahachie, Texas. 9 pp., 1 fig., May 1948.
- 293. Historical Ground-Water Uses by Municipalities for the Years 1955 Through 1959 for Selected Areas in Texas. 51 pp., 9 pls., Jan. 1961.
- *294. Water Use Reported by Municipalities and Industries in Texas. 44 pp., June 1958.
- *296. Wharton County, Texas [Records of Wells]. 54 pp., map, 1940.
- *297. Ground-Water Resources of Wharton County, Texas, by J. R. Barnes. 86 pp., 1 fig., 3 pls., Nov. 1948.
- *298. Williamson County, Texas [Records of Wells], by J. C. Cumley, G. H. Cromack, and C. R. Follett. 95 pp., map, Jan. 1942.
- *299. Wilson County, Texas [Records of Wells]. 73 pp., map. Aug. 1936.
- *300. Memorandum Report on Water Well Contamination in the Saspamco Area, Wilson County, Texas [Contamination Report No. 3], by V. M. Shamburger, Jr. 15 pp., 1 fig., Sept. 1958.
- *301. Winkler County, Texas [Records of Wells]. 36 pp., map, May 1941.
- *302. Winter Garden District in Dimmit and Zavala Counties and Eastern Maverick County, Texas [Records of Wells]. 125 pp., 3 pls., 1940.
- *303. Wood County, Texas [Records of Wells], by C. R. Follett. 43 pp., map, June 1942.
- *304. Yoakum County, Texas [Records of Wells], by G. H. Cromack. 30 pp., map, May 1945.
- *305. Contamination of Surface and Ground Water in Southeast Young County, Texas, by R. T. Littleton. 15 pp., 1 fig., June 1956.

STATE RECLAMATION DEPARTMENT
REPORTS



REPORTS OF THE STATE RECLAMATION DEPARTMENT

Next listed are a report of the State Levee and Drainage Commissioner and numerous bulletins that were published by successive State Reclamation Engineers, which are now distributed by the Texas Water Development Board. Publications that are priced are so indicated in this list only if distribution stocks are available.

The office of State Reclamation Engineer was created by an act of the Thirty-third Legislature in 1913. An earlier act had created a State Levee and Drainage Board with comparable duties. In 1939, the functions of the State Reclamation Engineer were transferred to the Commissioner of the General Land Office and the office of State Reclamation Engineer was abolished. Under the provisions of Senate Bill 398 of the Fifty-second Legislature in 1962, the Board of Water Engineers was assigned the powers and duties of the State Reclamation Engineer; the Water Development Board now distributes these reports.

- * 1. The First Technical Report of the State Levee and Drainage Commissioner on the Reclamation of the Overflowed Lands. 78 pp., 1912.
- * 2. Levee and Drainage Laws of Texas. 61 pp., Dec. 1913.
- * 3. Amendments and Other Levee and Drainage Laws of Texas [To accompany Bulletin No. 2]. 23 pp., Apr. 1914.
- * 4. Levee and Drainage Laws of Texas. 91 pp., June 1915.
- * 5. Tables of Cubic Contents of Levee Embankments. 216 pp., June 1917.
- 5-A. Factors for Obtaining Cubic Yards on Sloping Cross Sections from Cubic Yards on Level Cross Sections--Base Widths and Vertical Heights on Level Cross Sections with Zero Crowns [Supplement to Bulletin No. 5]. 26 pp., Oct. 1918. Price: \$0.35.
- * 6. Tables of Velocity of Water in Open Channels, Derived from Kutter's Formula. 135 pp., Aug. 1917.
- * 7. Latitude, Longitude, and Sea Level Elevation of Bench Marks in Texas, Established by the State Reclamation Department, 1912-1917. 288 pp., Aug. 1917.
 - 8. Factors for the Interconversion of Latitudes and Departures in Feet and Differences of Latitude and Longitude in Seconds for Latitudes 25° to 50° [M. and P. Factors]. 57 pp., June 1918 (Sept. 1955). Price: \$3.00.
 - 9. Report of the State Reclamation Engineer for the Two Years ending August 31, 1918. 25 pp., Sept. 1918.
- *10. Levee and Drainage Laws of Texas: Digest of 1919 [with amendments to the drainage laws down to 1925]. 139 pp., Dec. 1919.
- *11. Table for Obtaining Differences of Elevation and Horizontal Distances from Vertical Angles and Stadia Distances [Stadia Table]. 141 pp., June 1921.
- *12. Levee Laws of Texas: Digest of 1925. 73 pp., July 1925.
- 13. Biennial Report of the State Reclamation Engineer, August 31, 1926, with a List of Levee Improvement Districts. 38 pp., Sept. 1926.
- *14. Latitude, Longitude, and Sea Level Elevation of Bench Marks in Texas, Established by the State Reclamation Department, 1916-1926, with a Reprint of Some Earlier Work. 187 pp., Dec. 1926.

^{*} Out of print. See Introduction.

14-A. Latitude, Longitude, and Sea Level Elevation of Bench Marks in Dallas, Kaufman, and Ellis Counties, Trinity River and White Rock Creek, 1926 [Reprint of part of Bulletin 14]. 42 pp., Nov. 1938. Price: \$0.35.

14-B. Latitude, Longitude, and Sea Level Elevation of Bench Marks in Houston and Leon Counties, Trinity River, 1923-25 [Reprint of part

of Bulletin 14]. 23 pp., Nov. 1938. Price: \$0.35.

14-C. Latitude, Longitude, and Sea Level Elevation of Bench Marks in Henderson, Anderson, and Freestone Counties, Trinity River and Cedar Creek, 1925 [Reprint of part of Bulletin 14]. 29 pp., Oct. 1938. Price: \$0.35.

14-D. Latitude, Longitude, and Sea Level Elevation of Bench Marks in Matagorda and Wharton Counties, Lower Colorado River, 1924 [Reprint of part of Bulletin 14]. 47 pp., June 1938. Price: \$0.35.

- 14-E. Latitude, Longitude, and Sea Level Elevation of Bench Marks in Hidalgo, Willacy, and Cameron Counties, Lower Rio Grande and Arroyo Colorado, 1924-25 [Reprint of part of Bulletin 14]. 27 pp., Oct. 1938. Price: \$0.35.
- 14-F. Latitude, Longitude, and Sea Level Elevation of Bench Marks in Delta, Hunt, and Hopkins Counties, South and Middle Sulphur Rivers, 1925 [Reprint of part of Bulletin 14]. 9 pp., Nov. 1938. Price: \$0.15.

14-G. Latitude, Longitude, and Sea Level Elevation of Bench Marks in Jim Wells, Nueces, and San Patricio Counties, Nueces River, 1925-26 [Reprint of part of Bulletin 14]. 23 pp., Dec. 1938. Price: \$0.35.

- 14-H. Latitude, Longitude, and Sea Level Elevation of Bench Marks in Falls, Burleson, Milam, Brazos, Washington, Grimes, and Waller Counties, Brazos River, Little River, and Big Creek [Reprint of part of Bulletin 14]. 23 pp., Jan. 1939. Price: \$0.35.
- 15. Forms for Use in Creating a Levee District Under the Act of 1925, Based on Court Records. 60 pp., June 1928.
- *16. Biennial Report of the State Reclamation Engineer, August 31, 1928, with a List of Levee Improvement Districts. 49 pp., Sept. 1928.
- *17. Latitude, Longitude, and Sea Level Elevation of Bench Marks in Texas, Established by the State Reclamation Department, 1925-1929. 133 pp., Apr. 1929.
 - 17-A. Latitude, Longitude, and Sea Level Elevation of Bench Marks in Navarro, Freestone, Kaufman, Henderson, and Anderson Counties: Chambers and Richland Creeks; Brushy, Kings, and Cedar Creeks; and Trinity River, 1925-29 [Reprint of part of Bulletin 17]. 33 pp., Oct. 1945 (Sept. 1955). Price: \$0.35.
 - 17-B. Latitude, Longitude, and Sea Level Elevation of Bench Marks in Travis, Fannin, and Wise Counties, Colorado River, North Sulphur River, and Denton Creek, 1925-29 [Reprint of part of Bulletin 17]. 16 pp., Sept. 1945. Price: \$0.35.

17-C. Latitude, Longitude, and Sea Level Elevation of Bench Marks in Galveston County (Mainland), 1925-29 [Reprint of part of Bulletin 17]. 46 pp., Oct. 1945 (Sept. 1955). Price: \$0.35.


17-D. Latitude, Longitude, and Sea Level Elevation of Bench Marks in Starr and Cameron Counties, Rio Grande River and Arroyo Colorado, 1925-29 [Reprint of part of Bulletin 17]. 20 pp., Oct. 1945 (July 1957). Price: \$0.35.

*18. A Study of Rainfall in Texas: Charts and Diagrams. 170 pp., Aug. 1929.

- *19. Biennial Report of the State Reclamation Engineer, August 31, 1930, with Lists of Levee Districts and Drainage Districts. 48 pp., Sept. 1930.
- *20. Latitude, Longitude, and Sea Level Elevation of Bench Marks in Texas, Established by the State Reclamation Department, 1929-1931, with Some Co-Operative Work. 151 pp., Aug. 1931.
- 21. Latitude, Longitude, and Sea Level Elevation of Bench Marks in Texas, Established by the State Réclamation Department, 1931-1932, with Some Earlier Work. 87 pp., Aug. 1932. Price: \$1.00.
- 22. Biennial Report of the State Reclamation Engineer, August 31, 1932, with Lists of Levee Districts and Drainage Districts. 47 pp., Sept. 1932.
- 23. Latitude, Longitude, and Sea Level Elevation of Bench Marks in Texas, Established by the State Reclamation Department, 1932-1934. 90 pp., Oct. 1934. Price: \$1.00.
- 24. Biennial Report of the State Reclamation Engineer, August 31, 1934, with Lists of Levee Districts and Drainage Districts. 44 pp., map, Oct. 1934.
- 25. Excessive Rainfall in Texas [Revision of Bulletin 18]. 157 pp., 115 figs., Nov. 1934. Price: \$2.00.
- *26. Texas Prison System Properties [Report of a complete survey of the Texas Prison System giving sketches and field notes for each farm]. 51 pp., 12 maps, Feb. 1935.
- 27. Practical Aspects of Flood Control and Reclamation of Overflowed Lands. 87 pp., 38 figs., Dec. 1935. Price: \$1.00.
- 28. Biennial Report of the State Reclamation Engineer, August 31, 1936, with Lists of Levee Districts and Drainage Districts. 68 pp., map, Oct. 1936.
- *29-A. Latitude, Longitude, and Sea Level Elevation of Bench Marks in Hidalgo and Willacy Counties, 1935-36. 52 pp., Feb. 1937 (Sept. 1955).
- *29-B. Latitude, Longitude, and Sea Level Elevation in Texas, Lampasas County, Sulphur and Burleson Creeks, 1936-38. 3 pp., July 1937.
- *30-A. Latitude, Longitude, and Sea Level Elevation of Bench Marks in Smith, Cherokee, and Nacogdoches Counties, Mud Creek and Angelina River, 1934-37. 45 pp., June 1938.
- 30-B. Latitude, Longitude, and Sea Level Elevation of Bench Marks in Nueces County, Corpus Christi and Vicinity, 1937-38. 15 pp., July 1938. Price: \$0.25.
- *30-C. Latitude, Longitude, and Sea Level Elevation of Bench Marks in Navarro County, Richland Creek, 1938. 17 pp., map, Aug. 1938.
- 31. Biennial Report of the State Reclamation Engineer, August 31, 1938. 38 pp., map, Dec. 1938.
- *32-A. Latitude, Longitude, and Sea Level Elevation of Bench Marks in Dallas County, Ten Mile Creek; Coryell County, Leon River; Eastland County, South Fork Leon River; Tom Green County, North Concho River; Grimes County, Caney Creek, 1935-1937. 20 pp., Mar. 1939 (Sept. 1955).
 - 32-B. Latitude, Longitude, and Sea Level Elevation of Bench Marks in Harris County, Houston Ship Channel and Industrial Area, 1938-39. 46 pp., map, May 1945 (Sept. 1955). Price: \$0.35.
- [33-38: We have no record of bulletins with these numbers.]
- 39-A. Latitude, Longitude, and Sea Level Elevation of Bench Marks in Fort Bend and Brazoria Counties, Brazos River, 1938. 15 pp., Oct. 1939 (Sept. 1955). Price: \$0.25.

- 39-B. Latitude, Longitude, and Sea Level Elevation of Bench Marks in Denton, Tarrant and Dallas Counties, Denton Creek, 1938. 8 pp., Dec. 1939 (July 1957). Price: \$0.15.
- 40-A. Latitude, Longitude, and Sea Level Elevation of Bench Marks in the City of Lufkin, Angelina County, 1939. 17 pp., Feb. 1940 (Sept. 1955). Price: \$0.35.
- 40-B. Latitude, Longitude, and Sea Level Elevation of Bench Marks in Montgomery, Walker, Grimes, Waller, San Jacinto, and Liberty Counties, San Jacinto River Conservation and Reclamation District, 1939. 27 pp., Mar. 1940 (Sept. 1955). Price: \$0.35.
- *-- Levee Report No. 1, Levee Improvement Districts of Texas. 60 pp., 4 maps, Jan. 1937.
- *-- Report of Colorado River Flood of July-August, 1938, Submitted to Senate Investigating Committee, 45th Legislature. 12 pp., 3 charts, Sept. 1938.
- *-- An Outline of Procedure for Running Third Order Transit Traverse and Computations of Geodetic Positions for Same as Followed by the Texas Reclamation Department. 1937.
- -- An Outline of the Procedure for Running Third Order Transit Traverse and Computations of Geodetic Positions for Same and Computed into Plane Coordinates as Followed by the General Land Office. 14 pp., map, May 1940 (Mar. 1946). Price: \$0.25.

TEXAS WATER DEVELOPMENT BOARD
PUBLICATIONS



REPORTS

R1. Ground-Water Resources of Jackson County, Texas, by E. T. Baker, Jr. 229 pp., 31 figs., 4 pls., Oct. 1965.

*R2. Base-Flow Studies, Nueces River, Texas, Quantity and Quality, November 23-25, 1964, by W. E. Reeves, P. B. Rohne, J. F. Blakey, and

C. R. Gilbert. 7 pp., Oct. 1965.

*R3. Hydrologic Studies of Small Watersheds, Deep Creek, Colorado River Basin, Texas, 1951-61, by W. B. Mills, H. N. McGill, and M. W. Flugrath. 123 pp., 11 figs., Nov. 1965.

Ground-Water Resources of Gonzales County, Texas, by G. H. Shafer. R4.

93 pp., 12 figs., 4 pls., Nov. 1965.

- R5. Reconnaissance of the Chemical Quality of Surface Waters of the Neches River Basin, Texas, by L. S. Hughes and D. K. Leifeste. 64 pp., 11 figs., 2 pls., Nov. 1965.
- Hydrologic Studies of Small Watersheds, Mukewater Creek, Colorado R6. River Basin, Texas, 1952-60, by S. P. Sauer. 70 pp., 18 figs., Nov. 1965.
- Chemical Composition of Texas Surface Waters, 1963, by L. S. Hughes R7. and D. K. Leifeste. 168 pp., 4 figs., 1 pl., Dec. 1965.
- Re-Use of Effluent in the Future, with an Annotated Bibliography, by R8. G. A. Whetstone. 187 pp., Dec. 1965 (Feb. 1967).
- R9. Use of Sewage Effluent for Production of Agricultural Crops. by Clark Harvey and Ronald Cantrell. 13 pp., Dec. 1965.
- R10. Studies of Playa Lakes in the High Plains of Texas. 17 pp., Dec. 1965.
- Importance of Irrigation Water to the Economy of the Texas High Plains, R11. by H. W. Grubb. 54 pp., 1 fig., Jan. 1966.
- R12. Ground-Water Resources of Caldwell County, Texas, by C. R. Follett. 141 pp., 18 figs., 3 pls., Jan. 1966.
- R13. Reconnaissance of the Chemical Quality of Surface Waters of the San Jacinto River Basin, Texas, by L. S. Hughes and Jack Rawson. 46 pp., 11 figs., 2 pls., Jan. 1966.
- Hydrologic Studies of Small Watersheds, Little Elm Creek, Trinity River R14. Basin, Texas, 1956-62, by E. E. Schroeder. 59 pp., 13 figs., Jan. 1966.
- R15. Ground-Water Resources of Gaines County, Texas, by P. L. Rettman and E. R. Leggat. 186 pp., 20 figs., 1 pl., Feb. 1966.
- Water-Level Data from Observation Wells in Culberson, Jeff Davis, R16. Presidio, and Brewster Counties, Texas, by W. R. Muse. 62 pp., 9 figs., 4 pls., Feb. 1966.
- Ground-Water Resources of Bee County, Texas, by B. N. Myers and O. C. R17. Dale. 105 pp., 11 figs., 4 pls., Feb. 1966.
- R18. Ground-Water Resources of Houston County, Texas, by G. E. Tarver. 89 pp., 21 figs., 3 pls., Mar. 1966.
- Ground-Water Resources of Guadalupe County, Texas, by G. H. Shafer. R19. 95 pp., 11 figs., 2 pls., Mar. 1966.
- R20. Ground-Water Resources of Lee County, Texas, by G. L. Thompson. 134 pp., 22 figs., 3 pls., Mar. 1966.
- Water-Level Data from Observation Wells in the Southern High Plains R21. of Texas, by S. W. Gammon and W. R. Muse. 537 pp., 52 figs., Apr. 1966.

^{*} Out of print. See Introduction.

- R22. Water-Delivery and Low-Flow Studies, Pecos River, Texas, Quantity and Quality, 1964 and 1965, by R. U. Grozier, H. W. Albert, J. F. Blakey, and C. H. Hembree. 23 pp., 6 figs., 2 pls., May 1966.
- R23. A Study of Some Effects of Urbanization on Storm Runoff from a Small Watershed, by W. H. Espey, Jr., C. W. Morgan, and F. D. Masch. 110 pp., 27 figs., Aug. 1966.
- R24. Effect of an Increased Heat Load on the Thermal Structure and Evaporation of Lake Colorado City, Texas, by G. E. Harbeck, Jr., J. S. Meyers, and G. H. Hughes. 37 pp., 10 figs., Aug. 1966.
- R25. Base-Flow Studies, Little Cypress Creek, Upshur, Gregg, and Harrison Counties, Texas, Quantity and Quality, January and June 1964, by J. T. Smith, J. H. Montgomery, and J. F. Blakey. 24 pp., 7 figs., 1 pl., Aug. 1966.
- R26. Base-Flow Studies, Big Elkhart and Little Elkhart Creeks, Trinity River Basin, Texas, Quantity and Quality, September 15-16, 1965, by W. B. Mills. 18 pp., 5 figs., Aug. 1966.
- R27. Ground-Water Resources of Harrison County, Texas, by M. E. Broom and B. N. Myers. 74 pp., 11 figs., Aug. 1966.
- R28. Analog Model Study of the Hueco Bolson near El Paso, Texas, by E. R. Leggat and M. E. Davis. 26 pp., 13 figs., Sept. 1966.
- R29. Base-Flow Studies, Upper Guadalupe River Basin, Texas, Quantity and Quality, March 1965, by H. L. Kunze and J. T. Smith. 34 pp., 11 figs., Sept. 1966.
- R30. Texas Droughts, Causes, Classification and Prediction, by J. T. Carr, Jr. 65 pp., 27 figs., Nov. 1966.
- *R31. Technical Papers on Selected Aspects of the Preliminary Texas Water Plan [Three technical papers presented at the October 1, 1966 meeting of the Texas Section, American Society of Civil Engineers]. 78 pp., Sept. 1966.
 - R32. Ground-Water Resources of Atascosa and Frio Counties, Texas, by W. H. Alexander, Jr., and D. E. White. 219 pp., 39 figs., Dec. 1966.
 - R33. Symposium on Consideration of Some Aspects of Storms and Floods in Water Planning [Eight technical papers presented at the October 7-9, 1965 meeting of the Texas Section, American Society of Civil Engineers]. 167 pp., 49 figs., Nov. 1966.
- R34. Ground-Water Resources of the San Antonio Area, Texas, A Progress Report on Studies, 1960-64, by Sergio Garza. 36 pp., 11 figs., Nov. 1966.
- R35. Quality of Water of Big Mineral Arm and Tributaries, Lake Texoma, Texas, January 18-20 and February 10-11, 1966, by H. B. Mendieta and P. W. Skinner. 20 pp., 4 figs., Nov. 1966.
- R36. Comparative Results of Sediment Sampling With the Texas Sampler and the Depth-Integrating Samplers, and Specific Weight of Fluvial Sediment Deposits in Texas, by C. T. Welborn. 117 pp., 32 figs., Jan. 1967.
- R37. Ground-Water Resources of Sabine and San Augustine Counties, Texas, by R. B. Anders. 127 pp., 16 figs., Jan. 1967.
- R38. Additional Technical Papers on Selected Aspects of the Preliminary Texas Water Plan [Four technical papers presented at the February 6-9, 1967 Environmental Engineering Conference of the American Society of Civil Engineers]. 97 pp., 19 figs., Feb. 1967.
- R39. Hydrologic Studies of Small Watersheds, Escondido Creek, San Antonio River Basin, Texas, 1955-63, by F. W. Kennon, J. T. Smith, and C. T. Welborn. 129 pp., 15 figs., Feb. 1967.

- R40. Progress of Topographic Mapping in Texas, 1958-1966, by G. E. Blomquist, 27 pp., 1 fig., 3 pls., Feb. 1967.
- R41. Ground-Water in the Flood-Plain Alluvium of the Brazos River, Whitney Dam to Vicinity of Richmond, Texas, by J. G. Cronin and C. A. Wilson. 230 pp., 28 figs., Mar. 1967.
- R42. Cost of Transporting Water by Pipeline, by Lockwood, Andrews and Newnam, Inc. 146 pp., 9 figs., Mar. 1967.
- R43. A New Concept--Water for Preservation of Bays and Estuaries, by Lockwood, Andrews and Newnam, Inc. 47 pp., 1 fig., Apr. 1967.
- R44. Future Water Requirements for the Production of Oil in Texas, by P. D. Torrey. 53 pp., 1 fig., Apr. 1967.
- R45. Suspended-Sediment Load of Texas Streams, Compilation Report, October 1961-September 1963, by H. M. Cook. 67 pp., 1 fig., Apr. 1967.
- R46. Occurrence and Quality of Ground Water in Brown County, Texas, by D. R. Thompson. 150 pp., 10 figs., May 1967.
- R47. Occurrence and Quality of Ground Water in Crockett County, Texas, by H. H. Iglehart. 165 pp., 22 figs., May 1967.
- R48. Dams and Reservoirs in Texas, Historical and Descriptive Information, December 31, 1966, by C. L. Dowell and S. D. Breeding. 276 pp., 21 photos, 1 pl., June 1967.
- R49. Hurricanes Affecting the Texas Gulf Coast, by J. T. Carr, Jr. 68 pp., 23 figs., June 1967.
- R50. Ground-Water Resources of Mitchell and Western Nolan Counties, Texas, by V. M. Shamburger, Jr. 184 pp., 23 figs., June 1967.
- R51. Reconnaissance Investigation of the Ground-Water Resources of the Colorado River Basin, Texas, by J. R. Mount, F. A. Rayner, V. M. Shamburger, Jr., R. C. Peckham, and F. L. Osborne, Jr. 119 pp., 11 figs., 17 pls, July 1967.
- R52. Occurrence and Quality of Ground Water in Archer County, Texas, by D. E. Morris. 85 pp., 12 figs., July 1967.
- R53. The Climate and Physiography of Texas, by J. T. Carr, Jr. 35 pp., 8 figs., July 1967.
- R54. Hydrologic Studies of Small Watersheds, Pin Oak Creek, Trinity River Basin, Texas, 1956-62, by J. T. Smith and C. T. Welborn. 75 pp., 26 figs., Aug. 1967.
- R55. Study and Interpretation of Chemical Quality of Surface Waters in the Brazos River Basin, Texas, by Jack Rawson. 118 pp., 10 figs., July 1967.
- R56. Availability and Quality of Ground Water in Fayette County, Texas, by L. T. Rogers. 134 pp., 17 figs., Aug. 1967.
- R57. Occurrence and Quality of Ground Water in Coleman County, Texas, by L. E. Walker. 111 pp., 12 figs., Sept. 1967.
- R58. Occurrence and Quality of Ground Water in Montague County, Texas, by D. C. Bayha. 107 pp., 13 figs., Aug. 1967.
- R59. Ground-Water Resources of Jasper and Newton Counties, Texas, by J. B. Wesselman. 186 pp., 31 figs., Sept. 1967.
- R60. Ground-Water Resources of Kendall County, Texas, by R. D. Reeves. 108 pp., 9 figs., Sept. 1967.
- R61. Ground-Water Resources of Brooks County, Texas, by B. N. Myers and O. C. Dale. 102 pp., 17 figs., Oct. 1967.
- R62. Ground-Water Resources of Ellis County, Texas, by G. L. Thompson. 128 pp., 17 figs., Oct. 1967.
- R63. Development of Ground Water in the Houston District, Texas, 1961-65, by R. K. Gabrysch. 39 pp., 19 figs., Oct. 1967.

- R64. Monthly Reservoir Evaporation Rates for Texas, 1940 through 1965, by J. W. Kane. 121 pp., 7 figs., Oct. 1967.
- R65. Temperature of Texas Streams, by W. H. Goines. 242 pp., 1 fig., Nov. 1967.
- R66. Low-Flow Studies, Sabine and Old Rivers Near Orange, Texas, Quantity and Quality, April 12, October 31-November 4, 1966, by Jack Rawson, D. R. Reddy, and R. E. Smith. 27 pp., 7 figs., Nov. 1967.
- R67. Reconnaissance of the Chemical Quality of Surface Waters of the Trinity River Basin, Texas, by D. K. Leifeste and L. S. Hughes. 79 pp., 12 figs., Dec. 1967.
- R68. Ground-Water Resources of Austin and Waller Counties, Texas, by C. A. Wilson. 236 pp., 27 figs., Dec. 1967.
- R69. Characteristics of Tide-Affected Flow in the Brazos River Near Freeport Texas, March 29-30, 1965, by S. L. Johnson, Jack Rawson, and R. E. Smith. 77 pp., 7 figs., Dec. 1967.

CIRCULARS+

- C1. Texas Water Development Board List of Publications, November 1965. 47 pp., map, Nov. 1965.
- C2. Texas Water Development Board List of Publications, November 1966. 50 pp., map, Nov. 1966.
- C3. Texas Water Development Board List of Publications, January 1968. 57 pp., map, Jan. 1968.

[†] Published by the Texas Water Development Board. See p. 15 for Water Commission Circulars, those published before September 1, 1965.

PLANNING SERIEST

The Texas Water Development Board is presently engaged in the preparation of a comprehensive State Water Plan, as directed by Governor Connally and by Senate Bill 146 of the Fifty-Ninth Legislature. Many of the technical reports of this Agency were prepared primarily to make available basic data necessary to the preparation of such a plan (see Index). In addition, the following summary-type reports were published to inform the public of the purposes and some tentative proposals of water-resource development planning as it progresses. For information on some of the technical aspects of the proposed water plan, see also Reports 31 and 38 listed on page 40.

- Water for Texas--A Plan for the Future. 37 pp., 4 figs., 5 pls., May 1966: A discussion of the nature and benefits of a comprehensive water plan, containing a statewide summary of tentative water-development proposals as of May 1966.
- 23 basin summaries: Reports were published from June to August 1966 summarizing regional hydrology, water use, projected water needs, and the water-development projects tentatively proposed in the respective 23 major river and coastal basins of Texas. (Basin names and locations are shown on page 2 of this list of publications.) These reports were widely distributed in preparation for 26 public hearings on the proposed plan held during the summer of 1966. The proposals in these summaries are tentative, and are being re-evaluated in the light of data and testimony received in the hearings.

[†] Published by the Texas Water Development Board. See p. 18 for the earlier Planning Series of the Texas Water Commission.

INDEX

This index is designed as an aid in determining which reports relate to particular subjects and areas. Before ordering reports, please refer to the preceding lists for complete titles and to determine which reports may be priced or out of print.

Each report is referenced under the major topic or purpose of the report. Abbreviations used are as follows: B, Bulletin; C, Circular; MR, Memorandum Report; U, Unnumbered publication (numbers assigned for indexing purposes); R, Report of Water Development Board. LD denotes small quantities printed for limited distribution.

Ground Water

Counties

Included herein are reports of local areas within one or more counties as well as reports of county areas. Additional information for many of these counties may be found in the reports of larger districts and areas which are listed in the succeeding section of this index. For convenience, counties that are included in the larger districts and areas are referenced to them by footnotes.

Anderson: U 2. Andrews1: U 3, 4. Aransas: B 5703; U 5. Archer: R 52. Armstrong!: U 6. Atascosa: B 5416, 6015; U 7; R 32. Austin: U 8; R 41, 68. Bailey \bot : B 5406; U 9, 10. Bandera: B 6210. Bastrop: B 5413, 5702. Bee: U 12; R 17. Bell: B 5902; U 31. Bexar4: B 5606, 5911; U 13, 240. Blanco: U 14. Borden: LD-0265; U 16. Bosque: R 41. Brazoria2: B 5904; U 17, 18, 19, 20. Brazos: U 24, 25; R 41. Brewster: B 5712, 6111; R 16. Briscoel: B 5406; U 21. Brooks: U 22, 212; R 61. Cooke: U 90. Brown: U 23; R 46.

Burleson: U 26; R 41.

Burnet: MR 62-01. Caldwell: B 5702; U 27; R 12. Calhoun: B 6202; U 28. Callahan: U 29. Cameron 3/: B 5403, 6008. Camp: B 6517; U 30. Carson \bot : B 5802, 6102. 6402; U 32. Cass: U 33. Castrol: B 5406; U 34. Chambers: B 5605, 5901; U 35. Cherokee: U 49. Childress: B 5613, 5706; U 50, 186. Cochran B 5407 Coleman: LD-0362-MR; U 55; R 57. Collingsworth: B 5806; U 56, 186. Colorado: U 57. Coma 14: B 5610; U 58. 59. Cottle: B 5613.

Crockett: B 5903; R 47. Crosby $\frac{1}{2}$: B 5407; U 62. Culberson: B 5102, 5415, 6005; C 64-01; R 16. Dallam1/: B 5404; U 64. Dallas: U 65, 66. Dawson 1/: U 67. Deaf Smith B 5305; U 68, 69. DeWitt: B 6518; U 72. Dickens 1/: B 5801. Dimmit 5/: B 6003. Donley1: U 73, 186. Duval: B 6301; U 75, 212. Eastland: U 76. Ector1: B 5210; U 77. Edwards: B 6208; U 78. Ellis: U 292; R 62. El Paso: B 5206, 5417, 5603, 5615, 6203, 6204, 6514; U 79; R 28. Falls: R 41. Fayette: U 80; R 56. Fisher: MR 63-02. Floyd: B 5304; U 82, 83. Foard: B 5614; U 63, 83.

Crane: B 5604, 5906.

Fort Bend2/: B 5904; U 85, 86; R 41. Franklin: B 6517; U 30. Freestone: U 88. Frio: B 5416, 6015; R 32. Gaines 1: B 5407; U 89; R 15. Galveston2/: B 5502, 5808; U 91, 92. Garzal/: LD-0764. Gillespie: MR 63-03; U 93. Glasscock1/: B 5903; U 94. Goliad: B 5711; U 228. Gonzales: U 95; R 4. Gray $\frac{1}{2}$: B 6102, 6402. Grayson: B 6013; U 249, 250. Gregg: LD-0664; U 97, 98, 99. Grimes: U 100, 101; R 41. Guadalupe: B 5610; U 103; R 19. Hale : B 5302, 6010; U 104, 105. Hall: U 186. Hansford B 5404; U 106, 193. Hardeman: B 5613; U 107. Hardin: B 6406; U 108. Harris2: B 5409; U 109. Harrison: U 110, 111, 112; R 27. Hartley $\frac{1}{2}$: B 5404; U 113. Haskell: B 5503, 6009, 6209; LD-0364-MR. Hays4: B 5501, 5612, >6004; U 114. Hemphill B 5806. Henderson: U 115. Hidalgo3/: B 6008; U 116, 117, 117a, 118. Hill: LD-0263-MR; R 41. Hockley $\frac{1}{2}$: B 5407; U 126. Hopkins: U 127. Houston: R 18. Howard: LD-0163-MR. LD-0265; U 140.

Hudspeth: B 5004, 5415, 6005, 6204; C 64-01. Hunt: U 96. Hutchinson B 5404. Irion: U 142. Jackson: B 5804; U 144; R 1. Jasper: U 145; R 59. Jeff Davis: B 5102, 5415, 5712, 6005; R 16. Jefferson: U 146. Jim Hogg: U 147. Jim Wells: B 6301; U 148, 212. Jones: B 5418; U 149, 150. Karnes: B 6007; U 151. Kendall: B 5204; U 152; R 60. Kenedy: U 153. Kent: B 5801. King: B 5613, 5801. Kinney4: B 5611, 6216; U 154. Kleberg: B 6301; U 212. Knox: B 5503, 6009, 6209, 6521; U 155, 156. Lamb $\frac{1}{:}$ B 5306, 5704; U 157. La Salle: B 6520. Lavaca: U 158. Lee: U 159; R 20. Leon: B 6513; U 160. Liberty: B 5901; U 161. Limestone: MR 62-02. Lipscomb_: Live Oak: B 6105, 6301; U 162. Loving: B 5408; U 209a. Lubbock1: B 5303; U 175, 176, 177. Lynn½: B 5207, 5407. McCulloch: B 6017. McLennan: B 5902; U 288; R 41. McMullen: B 6520. Marion: U 179, 180. Martin 1: B 5405; U 181. Mason: U 182. Matagorda: B 5804;

Maverick5: Medina4: B 5601, 5609. Menard: B6519. Midland 1/: B 5906; U 187. Milam: U 188; R 41. Mitchell: B 5907; U 189; R 50. Montague: U 190; R 58. Montgomery: B 5901; U 191, 192. Moore B 5404; U 193. Morris: B 6517; U 194. Mot ley1/: Nacogdoches: U 195, 236a. Navarro: B 6002. Newton: U 145; R 59. Nolan: B 5907; U 196; R 50. Nueces: B 6301; U 197. Ochiltree 1: B 5404; U 198. Oldham1: U 199. Orange: B 6516; U 200. Panola: U 202. Parker: B 5103. Parmer 1: B 5406; U 203. Pecos: B 6106, 6507; U 208, 209, 209a. Potter B 5406, 5701; U 1, 211. Presidio: B 5712, 6110; R 16. Rains: U 223. Randall B 5406, 5701; U 1, 224. Reagan: B 5903. Real: B 5803. Reeves: B 5202, 5414, 6214, 6507; U 11, 209a, 226. Refugio: B 6312; U 227, 228. Roberts 1: B 5806; U 231. Robertson: U 232; R 41. Runnels: U 236. Rusk: LD-0262-MR; U 236a, 237, 238. Sabine: U 239; R 37. San Augustine: U 239; R 37. San Jacinto: U 241. San Patricio: B 5703; U 242. San Saba: U 243, 244. Scurry: LD-0464-MR; U 245. Shelby: U 236a, 247, 248.

U 183, 184.

Sherman $\frac{1}{2}$: B 5404. Smith: B 6302; U 267, 280. Somervell: B 5902. Starr3: B 5209, 6008. Stephens: B 6412; U 270. Sterling: B 5907; U 271. Steonwall: B 5801; LD-0364-MR. Swisher $\underline{1}$: B 5307; U 274, 275. Tarrant: B 5709; U 87. Taylor: U 276. Terrell: B 5903. Terry $\frac{1}{2}$: B 5407; LD-0864; U 277.

Titus: B 6517; U 30. Tom Green: B 5411, 5907; U 279. Travis: B 5612, 5708; U 282. Upshur: U 283. Upton: B 5903. Uvalde4: B 5611, 6212; U 284. Val Verde: B 5611; U 285. Victoria: B 6202; LD-0564-MR; U 287. Walker: B 5003. Waller2/: B 5208 5904; U 289; R 41, 68. Ward: B 5202, 5408; U 209a.

Washington: U 290; R 41. Wharton: B 5804; U 210, 296, 297. Wheeler: B 5806. Wilbarger: B 5301, 5614; LD-0365; U 163, Willacy3/: Williamson: B 5612; U 298. Wilson: B 5710; U 299, 300. Winkler : B 5916; U 301. Wood: LD-0162-MR; U 303. Yoakum¹: U 304. Young: B 6415; U 305. Zavala5/: U 284.

Areas or Districts

High Plains Area: B 5104; U 119 through 124. Northern High Plains [Panhandle Area north of Canadian River]: B 5707, 5909, 6012, 6103, 6109, 6213. Southern High Plains [Parts of Panhandle Area south of Canadian River and extending southward through Andrews and Martin Counties]: B 5402, 5410, 5607, 5705, 5908, 6011, 6101, 6107, 6207; U 125; R 21.

Houston-Galveston-Texas City Area: B 5001, 5101, 5201, 5401, 5602, 5805, 6211, 6303, 6508; U 128 through 139; R 63.

Lower Rio Grande Valley Area [in Cameron, Hidalgo, Starr, and Willacy Counties]: B 6014; U 164 through 174.

San Antonio Area [Area of Edwards Underground Reservoir extending west into Kinney County and east into Hays County]: B 5412, 5608, 6201; R 34.

Winter Garden District [Area of Carrizo fresh water aquifer in Dimmit, Zavala, and eastern Maverick Counties]: B 5203, 5617; U 302.

River Basins

Brazos River Basin: B 6310. Canadian River Basin: B 6016. Colorado River Basin: R 51.

Guadalupe, San Antonio, and Nueces River Basins: B 6409.

 $[\]frac{1}{2}$ See High Plains Area. $\frac{2}{2}$ See Houston-Galveston-Texas City Area.

^{3/} See Lower Rio Grande Valley Area.

⁴ See San Antonio Area.

See Winter Garden District.

Gulf Coast Region [includes Lavaca and San Jacinto River Basins and coastal parts of other major basins]: B 6305. Neches River Basin: B 6308.

Red River, Sulphur River, and Cypress Creek Basins: B 6306. Rio Grande Basin: B 6502; C 63-05.

Sabine River Basin: B 6307. Trinity River Basin: B 6309.

Statewide

Chemical analyses, mathematical method of comparing: U 185. Computing and modeling techniques, manual of: LD-0165. Conservation districts, underground water: U 60. Publications, ground-water annotated biblio.: C 64-02. Underground waters, survey of: U 281. Use estimates of ground water in watersheds: U 102.

Surface Water

Bays and estuaries --

Tide-affected flow, Brazos River near Freeport: R 69.

Water requirements for preservation: R 43.

Drainage area determinations --

Coastal areas between Brazos River and Rio Grande Basins: C 65-01.

Neches River Basin and Neches-Trinity Coastal Area: C 62-03.

Sabine River Basin and Sabine-Neches Coastal Area: C 62-02.

San Antonio River Basin: C 63-07.

San Jacinto River Basin and San Jacinto-Brazos Coastal Area: C 62-05.

Trinity River Basin and Trinity-San Jacinto Coastal Area: C 63-01.

Evaporation --

Effect of increased heat load on: R 24.

Monthly rates at reservoirs: B 6006; R 64.

Retardation: B 6401.

Floods: B 6311, 6414; U 278, 282a; R 33.

Index to surface-water records: B 5205, 5807-B; C 62-04.

Playa Lakes: R 10.

Publications, surface-water annotated biblio.: C 63-04.

Quality-of-water studies, chemical--

Annual statewide reports: U 36 through 47; B 5905, 5915, 6104, 6205,

6215, 6304, 6501; R 7.

Brazos River Basin, review of data-collection program: U 48.

Brazos River near Possum Kingdom Dam:

Hubbard Creek Watershed: B 6411.

Lake Texoma: R 35.

Reconnaissance studies:

Brazos River Basin: R 55.

Neches River Basin: R 5.

Program outline: C 62-01.

Sabine River Basin, Texas and Louisiana: B 6405.

San Jacinto River Basin: R 13.

Trinity River Basin: R 67.

Stratification studies in Belton, Whitney, and Possum Kingdom Reservoirs: MR 6301.

Reservoirs: B 6404, 6408; U 201, 272; R 48.

Resources, inventory of: U 273.

River Flow, natural depletion of: U 74.

Runoff from watersheds and sub-basins: B 6001.

Effect of urbanization on: R 23.

Sediment data --

Inventory and use of: B 5912.

Specific weight of sediments: R 36.

Suspended-sediment loads in streams:

Annual reports: U 251 through 266.

Compilations: B 6108, 6410; R 45.

Suspended-sediment sampling methods: R 36.

Small-watershed investigations --

Deep Creek, Colorado River Basin: R 3.

Escondido Creek, San Antonio River Basin: R 39.

Little Elm Creek, Trinity River Basin: R 14.

Mukewater Creek, Colorado River Basin: R 6.

Pin Oak Creek, Trinity River Basin: R 54.

Waller Creek, Colorado River Basin: R 23.

Spillway, model studies: U 269.

Streamflow measurements: B 5807-A, 5807-C.

Stream-gaging program, evaluation of and recommendations for: B 5807-E.

Temperature of streams: R 65.

Terminology: LD-0164-MR.

<u>Water-Resources</u> Development Planning

Planning Series: See pages 18 and 43.

Technical papers: R 31, 33, 38, 42, 43, 44. (Other reports of studies used in

planning are listed topically in this index.)

Other Topics

Climate: R 53.

Division of Rio Grande waters, brief review of U.S.-New Mexico treaty: U 15a.

Desalinization: B 6206.

Droughts: B 5914, 6512; R 30.

Hurricanes: R 49.

Hydrology, development of the science: C 63-03.

Irrigation: B 6018, 6413, 6413-A, 6515; U 61, 143, 246, 268; R 8, 9, 11.

Low-flow investigations (including water-delivery, base-flow, and channel gain and loss studies)--

Summary volume, 1918-1958: B 5807-D.

Big Elkhart and Little Elkhart Creeks: R 26.

Cibolo Creek: B 6511.

Guadalupe River, Comal County: B 6503.

Lampasas River: B 6506.

Little Cypress Creek: R 25.

Llano River: B 6505.

Nueces River: B 6509; R 2.

Pecos River: R 22.

Pedernales River: B 6407.

Sabine and Old Rivers near Orange: R 66.

San Gabriel River: B 6510.

Upper Guadalupe River Basin: R 29.

Meteorological data, index: B 5913.

Publications, listings: C 62-06, 63-06, 64-03 (page 15); C 1, 2, 3 (page 42); U 217 through 221.

Reclamation Engineer, reports: See page .

Recreation facilities at major reservoir sites: LD-0264-MR.

Re-use of effluent: R 8, 9.

Topographic mapping: R 40.

Water conferences, compilations of papers presented: U 59a through 59e.

Water-development activities, history of: B 6403.

Water Resources Committee, report to: U 291.

Water requirements surveys: B 5910; R 44.

Water supply and use, public and industrial supply inventory: C 63-02; U 213 through 216, 293, 294.

Water use, major crops consumption: B 6019.

Weather modification: B 6504.